TIMMONS CEMETERY, 89-1

Summary Report

The Timmons Cemetery has perhaps the most unique appearance of any in Madison County, but certainly among those on Redstone Arsenal. It reminds the visitor of a New Orleans style cemetery, with above-ground box tombs surrounded by a large brick wall with an entrance gate. In addition to the walled area, there is an outer burial ground to the east of the gate, with at least one marked grave therein. It is possible that the walled spaces were all taken when the last of the Timmons family was to be buried, so the courtyard area was used for J. H. Timmons. [Detail in the reduced size images of this report can be viewed at 200% if using a computer to review the CD-ROM files; otherwise, a good optical magnifying glass is recommended whenever needed.]



Timmons Cemetery, Redstone Arsenal, Madison Co., AL, July, 2002.




Timmons Cemetery, Redstone Arsenal, Madison Co., AL, July, 2002.

(View inside the walled enclosure, looking to the southeast from near the north wall)



Timmons Cemetery, Redstone Arsenal, Madison Co. AL, Dec. 3, 2002

(View from atop the south wall, looking to the northwest)




Timmons Cemetery, Redstone Arsenal, Madison Co., AL, July, 2002. (Grave outside east wall.)



Timmons Cemetery, Redstone Arsenal, Madison Co., AL, July, 2002. (Rene Seigh at gate.)

(Overview of the walled cemetery and its "apron". It is believed that there are probably several unmarked graves within the wire fenced area and further out, to the east, where the photographer was standing for this shot.)



Timmons Cemetery, Redstone Arsenal, Madison Co., AL, July, 2002.

J.H. (John) Timmons (1868-1899) was not the patriarch of the clan in Madison County. He was a son of William H. Timmons (1839-1906), who in turn was a son of John Timmons (1790-1845). It was this early John Timmons who first came to Madison County and purchased the family lands that eventually became part of Redstone Arsenal. The senior John Timmons' grave is in the southwest corner of the walled cemetery area.



Timmons Cemetery, Redstone Arsenal, Madison Co. AL, Dec. 3, 2002



Timmons Cemetery, Redstone Arsenal, Madison Co. AL, Dec. 3, 2002

Since John Timmons died in 1845, he is not listed in the 1850 census, which was the first in the United States to list every member's name in each household and to record the place of birth. In fact, John and his wife, Catherine ("Kittie") Quay Finch Timmons (1808 – 1840) plus 4 of their children had passed on by the time of the 1850 census, leaving their son William H. Timmons as a young orphan. William was "taken in" for a time by the nearby Hardie and Simpson families, but later his maternal "old maid" aunt Margaret L. Finch came to run the Timmons household until he reached adulthood. Even after that, she stayed on as a part of William's family until her death in 1899, as reflected in the 1880 census record below.

(EXCERPTED FAMILIES, 1880 MAD. CO. AL)

[William H. Timmons & Margaret Finch on page

139-D of census]

Census Place: Stevenson, Jackson, Alabama

Source: FHL Film 1254016 National Archives Film T9-0016 Page 92C

RelationSex Marr Race Age Birthplace

Allie P. JOYNER Self M S W 30 AL

Census Place: Stevenson, Jackson, Alabama

Source: FHL Film 1254016 National Archives Film T9-0016 Page 92C

RelationSex Marr Race Age Birthplace **Richard JOYNER** Self M S B 28 AL **Emily JOYNER** B 35 Sister F W AL Richard JOYNER Nephew M S ΑL

Census Place: Stevenson, Jackson, Alabama

Source: FHL Film 1254016 National Archives Film T9-0016 Page 92C

RelationSex Marr Race Age Birthplace Geo. W. RICE Self M W W 72 TN Orpha DUNLOP Dau F W W 38 ΤN Frank DUNLOP GSon M S W 14 AL

Census Place: Township 4, Madison, Alabama

Source: FHL Film 1254021 National Archives Film T9-0021 Page 131A

Birthplace RelationSex Marr Race Age Sidny BEASLEY Self M М В 38 ΑL Judy BEASLEY Wife F M В 30 ΑL Ella BEASLEY Dau F S В 4 ΑL 2 Jane BEASLEY Dau F В ΑL

Census Place: Township 5, Madison, Alabama

Source: FHL Film 1254021 National Archives Film T9-0021 Page 132A

RelationSex Marr Race Age Birthplace **Thomas LEWIS** 27 Self M M В ΑL Mahala LEWIS Wife F 26 ΑL M В Mollie LEWIS Dau F S В 5 ALLaura LEWIS Dau F S В 3 ΑL Frank LEWIS Son M S В 1 ΑL

Source: FHL Film 1254021 National Archives Film T9-0021 Page 132A

	RelationSex	Marr F	Race	Age	Birthplace
Frank LIGHTFOOT	Self M	M	В	34	AL
Lucy LIGHTFOOT	Wife F	M	В	24	AL
Claud LIGHTFOOT	Son M	S	В	5	AL
James LIGHTFOOT	Son M	S	В	3	AL
Waddie LIGHTFOOT	Son M	S	В	3M	AL
James LIGHTFOOT	Brother M	S	В	17	AL
Laura LIGHTFOOT	Niece F	S	В	14	AL
Stepney LIGHTFOOT	Nephew M	S	В	8	AL

Census Place: Township 5, Madison, Alabama

Source: FHL Film 1254021 National Archives Film T9-0021 Page 132A

Washington MILLER

Adaline MILLER

RelationSex Marr Race Age Birthplace

Self M M B 48 AL

Wife F M B 50 VA

Census Place: Township 5, Madison, Alabama

Source: FHL Film 1254021 National Archives Film T9-0021 Page 132A

	RelationSex I	Birthplace			
Bass LIGHTFOOT	Self M	M	В	48	AL
Fannie LIGHTFOOT	Wife F	M	В	32	AL
Tysen LIGHTFOOT	Son M	S	В	15	AL
Francis LIGHTFOOT	Dau F	S	В	12	AL
Birdie LIGHTFOOT	Dau F	S	В	3	AL
Pauline LIGHTFOOT	Dau F	S	В	17	AL

Census Place: Township 5, Madison, Alabama

Source: FHL Film 1254021 National Archives Film T9-0021 Page 132A

RelationSex Marr Race Age Birthplace Julian VANN Self M М B 27 AL Icie VANN Wife F В 23 M ΑL John VANN Son M S В 4 ΑL Ella VANN Dau F S 2 AL

Census Place: Township 5, Madison, Alabama

Source: FHL Film 1254021 National Archives Film T9-0021 Page 132A

Jerry HORTONRelationSex Marr RaceAgeBirthplaceSelf MSB25ALMattie HORTONSister FSB18AL

Census Place: Township 5, Madison, Alabama

Source: FHL Film 1254021 National Archives Film T9-0021 Page 132A

RelationSex Marr Race Age Birthplace

I. A. LANIER

Mary LANIER

RelationSex Marr Race Age Birthplace

Self M S W 63 TN

Other F W B 75 TN

Census Place: Madison, Alabama

Source: FHL Film 1254021 National Archives Film T9-0021 Page 132A

	RelationSex I	Marr	Race	Age	Birthplace
Ann TONEY	Self F	W	В	48	GA
Percy TONEY	Son M	Μ	В	24	AL
Olie TONEY	Dau F	S	MU	18	AL
Alexander TONEY	Son M	S	MU	11	AL
Charity TONEY	Dau F	S	MU	8	AL
William TONEY	Son M	S	MU	6	AL
Sallie TONEY	DauL F	Μ	MU	18	AL
Late TONEY	Other M	S	В	22	AL
Look HORTON	Other M	S	В	15	AL

Census Place: Madison, Alabama

Source: FHL Film 1254021 National Archives Film T9-0021 Page 132A

	RelationSex N	Age	Birthplace		
W. H. LANIER	Self M	M	W	60	TN
Rena J. LANIER	Wife F	M	W	47	AL
Mollie D. LANIER	Dau F	S	W	22	AL
Rena S. LANIER	Dau F	S	W	19	AL
Lucy LANIER	Dau F	S	W	13	AL
Birdie LANIER	Dau F	S	W	17	AL

Census Place: Madison, Alabama

Source: FHL Film 1254021 National Archives Film T9-0021 Page 132B

	RelationSex Marr Race			Age	Birthplace
Milton LANIER	Self M	M	В	36	AL
Rebecca LANIER	Wife F	M	В	32	AL
James LANIER	Son M	S	В	15	AL
Emily LANIER	Dau F	S	В	12	AL
Mary LANIER	Dau F	S	В	8	AL
Mattie LANIER	Dau F	S	В	6	AL
Ida LANIER	Dau F	S	В	1	AL

Census Place: Township 5, Madison, Alabama

Source: FHL Film 1254021 National Archives Film T9-0021 Page 132B

Jarret JONES
Self M M B 80 NC
Violette JONES
Wife F M B 69 NC

Census Place: Township 5, Madison, Alabama

Source: FHL Film 1254021 National Archives Film T9-0021 Page 132B

	Age	Birthplace			
Albert LANIER	Self M	M	В	49	AL
Veiny LANIER	Wife F	M	В	40	AL
Jerry LANIER	Son M	S	В	12	AL
Julia LANIER	Dau F	S	В	10	AL
Charity LANIER	Dau F	S	В	8	AL

Ben Anna LANIER	Dau F	S	В	6	AL
James TONEY	SSon M	S	MU	20	AL
Virginia TONEY	SDau F	S	MU	16	AL
Thomas CAVER	Other M	S	В	22	AL
Jerry HORTON	Other M	S	В	19	AL

Source: FHL Film 1254021 National Archives Film T9-0021 Page 132B

	RelationSex	Marr	Race	Age	Birthplace
Frank HORTON	Self M	M	В	46	AL
Margaret HORTON	Wife F	M	MU	37	AL
Alice HORTON	Dau F	S	MU	18	AL
Lacy LIGHTFOOT	Other F	S	В	18	AL
Sophiah HORTON	Mother F	W	В	65	AL
John KING	Other M	S	В	15	AL
Claricy ALLEN	Aunt F	W	В	70	AL
Leneya JORDAN	Nephew M	S	В	3	AL

Census Place: Madison, Alabama

Source: FHL Film 1254021 National Archives Film T9-0021 Page 132B

	RelationSex Marr Race Age				e Birthplace		
Robert LOURY	Self M	M	В	38	AL		
Kittie LOURY	Wife F	M	В	30	AL		
Levii LOURY	Son M	S	В	15	AL		
Thomas LOURY	Son M	S	В	12	AL		
Mary LOURY	Dau F	S	В	8	AL		
John LOURY	Son M	S	В	5	AL		

Census Place: Madison, Alabama

Source: FHL Film 1254021 National Archives Film T9-0021 Page 132B

RelationSex	Marr F	Race	Age	Birthplace
Self F	W	В	60	AL
Dau F	W	В	28	AL
Son M	S	В	27	AL
Son M	S	В	20	AL
Niece F	S	В	16	AL
GSon M	S	В	3	AL
GSon M	S	В	3	AL
	Self F Dau F Son M Son M Niece F GSon M	Self F W Dau F W Son M S Son M S Niece F S GSon M S	Self F W B Dau F W B Son M S B Son M S B Niece F S B GSon M S B	Dau F W B 28 Son M S B 27 Son M S B 20 Niece F S B 16 GSon M S B 3

Census Place: Township 5, Madison, Alabama

Source: FHL Film 1254021 National Archives Film T9-0021 Page 133C

	RelationSex Marr Race			Age	Birthplace	
George ADAMS	Self M	M	В	30	MS	
Mahala ADAMS	Wife F	M	В	28	AL	
Donalson ADAMS	Son M	S	В	7	AL	
Jackson ADAMS	Son M	S	В	5	AL	
Ada ADAMS	Dau F	S	В	3	AL	

Source: FHL Film 1254021 National Archives Film T9-0021 Page 133C

RelationSex Marr Race Age Birthplace

Samuel GAINS
Self M M B 23 AL

Martha GAINS
Wife F M B 20 AL

Census Place: Township 5, Madison, Alabama

Source: FHL Film 1254021 National Archives Film T9-0021 Page 133C

	RelationSex Marr Race			Age	Birthplace
James WILLIS	Self M	M	В	48	AL
Lizzie WILLIS	Wife F	M	В	40	KY
Anna WILLIS	Dau F	S	В	20	AL
Lucinda WILLIS	Dau F	S	В	18	AL
Matilda WILLIS	Dau F	S	В	13	AL
John WILLIS	Son M	S	В	12	AL
Sallie WILLIS	Dau F	S	В	10	AL
Lizzie WILLIS	Dau F	S	В	8	AL
George WILLIS	Son M	S	В	3	AL

Census Place: Madison, Alabama

Source: FHL Film 1254021 National Archives Film T9-0021 Page 133C

	RelationSex Marr Race			Age	Birthplace
Lucy JORDAN	Self F	W	W	54	AL
Walter JORDAN	Son M	S	W	24	AL
Mary JORDAN	Dau F	S	W	22	AL
Lucidlo JORDAN	Son M	S	W	20	AL
Henry JORDAN	Other M	S	В	20	AL
Violet JORDAN	Other F	S	В	26	AL

Census Place: Madison, Alabama

Source: FHL Film 1254021 National Archives Film T9-0021 Page 133C

	RelationSex Marr Race			Age	Birthplace
Calvin JORDAN	Self M	M	В	52	AL
Elizabeth JORDAN	Wife F	M	В	40	AL
Joe SWAINIGAN	Other M	S	В	31	AL
Rhubun JESSIE	Other M	W	В	68	AL

Census Place: Township 5, Madison, Alabama

Source: FHL Film 1254021 National Archives Film T9-0021 Page 133C

	RelationSex Marr Race				Birthplace
Ann JORDAN	Self F	W	В	40	AL
Charlie JORDAN	Son M	S	В	16	AL
Charity JORDAN	Dau F	S	В	14	AL
Jinkens JORDAN	Son M	S	В	10	AL
Lucy JORDAN	Dau F	S	В	8	AL

Source: FHL Film 1254021 National Archives Film T9-0021 Page 133C

	RelationSex Marr Race			Age	Birthplace
Joseph JORDAN	Self M	M	В	42	AL
Louisa JORDAN	Wife F	M	В	40	AL
Donalson JORDAN	Son M	S	В	16	AL
Moses JORDAN	Son M	S	В	14	AL
Sherman JORDAN	Son M	S	В	12	AL
Jerry MCDONALD	SonL M	M	В	28	AL
Adaline MCDONALD	Dau F	M	В	26	AL
Willie MCDONALD	GSon M	S	В	1	AL
Mingo LANIER	Other M	S	В	50	AL

Census Place: Madison, Alabama

Source: FHL Film 1254021 National Archives Film T9-0021 Page 133D

RelationSex Marr Race Age **Birthplace Robert SIMPSON** Self M M В 45 ΑL Sarah SIMPSON Wife F 28 ΑL Μ В Robert SIMPSON S В 8 ΑL Son M

Census Place: Madison, Alabama

Source: FHL Film 1254021 National Archives Film T9-0021 Page 134A

RelationSex Marr Race Age Birthplace **Barret JACOBS** Self M M MU 28 ΑL Kittie JACOBS Wife F 20 ΑL M MU Kittie JACOBS Dau F 5M AL S MU

Census Place: Madison, Alabama

Source: FHL Film 1254021 National Archives Film T9-0021 Page 134A

	RelationSex Marr Race			Age	Birthplace
William SIMPSON	Self M	M	В	45	AL
Caroline SIMPSON	Wife F	M	В	45	AL
Ada SIMPSON	Dau F	S	В	8	AL
Nancy SIMPSON	Dau F	S	В	5	AL
Margarett SIMPSON	Dau F	S	В	3	AL
Cora SIMPSON	Dau F	S	В	1	AL
Sallie MURPHFY	Niece F	W	В	19	ΑI

Census Place: Madison, Alabama

Source: FHL Film 1254021 National Archives Film T9-0021 Page 134A

RelationSex Marr Race Age Birthplace Isaac RIGHT Self M M В 32 ΑL Louisa RIGHT Wife F Μ В 45 ΑL John RIGHT SSon M S В 16 ΑL Mary RIGHT Dau F S В 9 ΑL

Source: FHL Film 1254021 National Archives Film T9-0021 Page 134A

RelationSex Marr Race Age Birthplace

Ephram LYNCH
Self M M B 26 AL

Caroline LYNCH
Wife F M B 18 AL

Census Place: Madison, Alabama

Source: FHL Film 1254021 National Archives Film T9-0021 Page 134A

RelationSex Marr Race Age Birthplace Prince FENNEL Self M M В 28 ΑL Emma FENNEL Wife F M В 28 ΑL Susan FENNEL Dau F S В 4 AL Leila FENNEL Dau F S В 1 AL

Census Place: Madison, Alabama

Source: FHL Film 1254021 National Archives Film T9-0021 Page 134B

RelationSex Marr Race Birthplace Age Adlof SIMPSON Self M M W 24 AL Wife F Lura Lee SIMPSON M W 19 ΑL Walton SCOTT Cousin M S W 14 AL Other F Callie JORDAN W MU 23 AL Ida JORDAN Other F 2 S MU ΑL

Census Place: Township 5, Madison, Alabama

Source: FHL Film 1254021 National Archives Film T9-0021 Page 134B

	RelationSex Marr Race			Age	Birthplace
Claricy HORTON	Self F	W	В	40	AL
Malinda HORTON	Mother F	W	В	63	AL
Henry HORTON	Son M	S	В	20	AL
Percy HORTON	Son M	S	В	13	AL
Walter HORTON	Son M	S	В	5	AL
George HORTON	Son M	S	В	3	AL
John HORTON	Son M	S	В	1M	AL

Census Place: Township 5, Madison, Alabama

Source: FHL Film 1254021 National Archives Film T9-0021 Page 134B

Birthplace RelationSex Marr Race Age 22 Stepney LIGHTFOOT Self M M В ALMattie LIGHTFOOT Wife F M В 23 ALWillie LIGHTFOOT Son M S В 2 ΑL Oclana LIGHTFOOT S В 9 Niece F ΑL Liza SRRAGGINS Other F S B 45 AL

Census Place: Madison, Alabama

Source: FHL Film 1254021 National Archives Film T9-0021 Page 134B

Birthplace RelationSex Marr Race Age **Emphay TIMMSON** Self M M В 25 ΑL Anna TIMMSON Wife F Μ В 35 AL Charles TIMMSON Son M S В 15 ΑL Bettie TIMMSON Dau F S В 10 ΑL

Census Place: Madison, Alabama

Source: FHL Film 1254021 National Archives Film T9-0021 Page 134B

Willie LYNCH
RelationSex Marr Race Age Birthplace
Self M M B 45 AL
Francis LYNCH
Wife F M B 30 AL

Census Place: Madison, Alabama

Source: FHL Film 1254021 National Archives Film T9-0021 Page 135C

RelationSex Marr Race Age Birthplace John JACOBS Self M M MU 40 AL Wife F Vicy JACOBS 33 M MU ΑL Jake JACOBS Son M S MU 15 AL Lizzie JACOBS Dau F S MU 11 AL Son M 9 Wesley JACOBS S MU ΑL S MU Horris JACOBS Son M 5 AL Fullen JACOBS Son M S MU 3 AL Dau F Leila JACOBS ΑL S MU 1

Census Place: Madison, Alabama

Source: FHL Film 1254021 National Archives Film T9-0021 Page 135C

RelationSex Marr Race Age Birthplace

David JACOBS Self M M MU 40 AL Roberta JACOBS Wife

Roberta JACOBS Wife F M MU 29 AL Ruthie JACOBSDau F S MU 10 AL Walter JACOBSSon M S MU 6 AL

Census Place: Madison, Alabama

Source: FHL Film 1254021 National Archives Film T9-0021 Page 135C

RelationSex Marr Race Age Birthplace

Booker JACOBS Self M W MU 58 SC

George JACOBS Son M S MU 29 AL William JACOBS Son M S MU 22 AL F Lizer JACOBS Dau S MU 19 AL Prudence JACOBS Dau F S MU 16 AL

Census Place: Township 5, Madison, Alabama

Source: FHL Film 1254021 National Archives Film T9-0021 Page 135D

RelationSex Marr Race Age Birthplace

George TIMMINS Self M M B 25 AL Fannie TIMMINS Wife F M MU 21 AL

Census Place: Madison, Alabama

Source: FHL Film 1254021 National Archives Film T9-0021 Page 135D

	RelationSex Marr Race		Age	Birthplace	
John SHEFFIELD	Self M	M	MU	27	AL
Amanda SHEFFIELD	Wife F	M	MU	39	AL
Yancy HORTON	SSon M	S	MU	19	AL
Virginia HORTON	SDau F	S	MU	15	AL
Celia HORTON	SDau F	S	MU	13	AL
Everett HORTON	SSon M	S	MU	12	AL
Paris HORTON	Son M	S	MU	4	AL
Ida SHEFFIELD	Dau F	S	MU	9M	AL
James GILBRETH	Nephew M	S	MU	15	AL
King GOODLOE	Other M	M	В	55	AL

Census Place: Madison, Alabama

Source: FHL Film 1254021 National Archives Film T9-0021 Page 136A

	RelationSex	RelationSex Marr Race			Birthplace
Thomas ROOKS	Self M	M	В	25	AL
Fronia ROOKS	Wife F	M	В	23	AL
Sipio ROOKS	Son M	S	В	4	AL
Hayes ROOKS	Son M	S	В	2	AL
Jerry ROOKS	Brother M	S	В	11	AL
Pollie ROOKS	Mother F	W	В	50	AL
Willie TIMMONS	Other M	S	В	19	AL

Census Place: Township 5, Madison, Alabama

Source: FHL Film 1254021 National Archives Film T9-0021 Page 136B

	RelationSex I	RelationSex Marr Race				;
Chock TIMMONS	Self M	M	В	28	AL	
Rose TIMMONS	Wife F	M	В	25	AL	
Ada TIMMONS	Dau F	S	В	4	AL	
Eugene TIMMONS	Son M	S	В	2	AL	

Census Place: Madison, Alabama

Source: FHL Film 1254021 National Archives Film T9-0021 Page 136B

	RelationSex Marr Race				Birthplace
Sylus LYNCH	Self M	M	В	26	AL
Mollie LYNCH	Wife F	M	В	20	AL
Elliott LYNCH	Son M	S	В	4	AL

Census Place: Madison, Alabama

Source: FHL Film 1254021 National Archives Film T9-0021 Page 136B

	RelationSex I	Birthplace			
Wesley J. LANDMAN	Self M	M	W	43	AL
Marian LANDMAN	Wife F	M	W	31	AL
Mattie LANDMAN	Dau F	S	W	8	AL
Virginia LANDMAN	Dau F	S	W	6	AL

Nancy LANDMAN	Dau F	S	W	4	AL
Refave LANDMAN	Son M	S	W	2	AL
Lucinda TIMMONS	Other F	M	B	45	AL
Frank TIMMONS	Other M	M	В	61	AL
Marian TIMMONS	Other F	S	В	9	AL
Joseph TIMMONS	Other M	S	В	8	AL
Mark GUNNAL	Other M	S	В	25	AL

Source: FHL Film 1254021 National Archives Film T9-0021 Page 136B

	RelationSex Marr Race				Birthplace	
Frank JACOBS	Self M	M	MU	25	AL	
Liza JACOBS	Wife F	Μ	В	25	TN	
Madora JACOBS	Dau F	S	В	8	AL	
Francis JACOBS	Dau F	S	В	1	AL	

Census Place: Madison, Alabama

Source: FHL Film 1254021 National Archives Film T9-0021 Page 137C

000100: 111E111111 120 1021 140	tional / tronives i iiii		·	gc 1010	
	RelationSex M	Marr Race	Age	Birthplace	
Zeb. JOINER	Self M	M MU	23	AL	
Lizzie JOINER	Wife F	M MU	22	AL	
Arthor JOINER	Son M	S MU	7M	AL	

Census Place: Township 5, Madison, Alabama

Source: FHL Film 1254021 National Archives Film T9-0021 Page 137C

	RelationSex Marr Race			Birthplace
James LACY	Self M	M MU	40	AL
Prissilla LACY	Wife F	M MU	39	AL
Nellie LACY	Dau F	S MU	18	AL
Wyatt LACY	Son M	S MU	14	AL
Amanda LACY	Dau F	S MU	12	AL
Margaret LACY	Dau F	S MU	10	AL
Francis LACY	Dau F	S MU	8	AL
Thomas LACY	Son M	S MU	6	AL
Edith LACY	Dau F	S MU	4	AL
Russel LOWE	Other M	M B	41	AL
Flora LOWE	Other F	М В	29	AL
Anna LOWE	Other F	S B	8	AL
Sophia LOWE	Other F	S B	6	AL
Matilda LACY	Mother F	W MU	60	AL

Census Place: Madison, Alabama

Source: FHL Film 1254021 National Archives Film T9-0021 Page 138A

	RelationSex I	Age	Birthplace			
Munroe TIMMONS	Self M	M	В	36	AL .	
Harriet TIMMONS	Wife F	M	В	23	AL	
Gracie TIMMONS	Dau F	S	В	2	AL	
Charles HOGAN	Other M	S	В	22	AL	

Census Place: Madison, Alabama

Source: FHL Film 1254021 National Archives Film T9-0021 Page 139C

RelationSex Marr Race Age Birthplace

Self M M MU 58 AL

Silvia JOINER Wife F M B 53 AL

Julie TIMMONS Aunt F W B 88 AL

Census Place: Madison, Alabama

Source: FHL Film 1254021 National Archives Film T9-0021 Page 139C

	RelationSex Marr Race			Age	Birthplace
Tusese SHEREDAN	Self M	M	В	28	AL
Lucy SHEREDAN	Wife F	M	В	30	AL
John SHEREDAN	Son M	S	В	8	AL
Wiley SHEREDAN	Son M	S	В	7	AL
Lizzie SHEREDAN	Dau F	S	В	5	AL
Thomas SHEREDAN	Son M	S	В	4	AL
George SHEREDAN	Son M	S	В	2	AL
Turner SHEREDAN	Son M	S	В	2M	AL
Joseph SHEREDAN	Brother M	S	В	23	AL

Census Place: Madison, Alabama

Source: FHL Film 1254021 National Archives Film T9-0021 Page 139C

	RelationSex I	Birthplace		
Felix JOINER	Self M	M B	24	AL .
Millie JOINER	Wife F	M MU	23	AL
Richard JOINER	Son M	S MU	4	AL
Parthanna JOINER	Dau F	S MU	1	AL

Census Place: Township 5, Madison, Alabama

Source: FHL Film 1254021 National Archives Film T9-0021 Page 139C

	RelationSex Marr Race			Age	Birthplace
Wesley GRAHAM	Self M	M	В	35	AL
Levii GRAHAM	Father M	M	В	60	AL
Rilla GRAHAM	Mother F	M	В	60	AL
Benie GRAHAM	Son M	S	В	6	AL

Census Place: Township 5, Madison, Alabama

Source: FHL Film 1254021 National Archives Film T9-0021 Page 139C

	RelationSex	Birthplace				
Elisia TIMMONS	Self M	M	В	28	AL	
Liza TIMMONS	Wife F	M	В	25	AL	
Henry TIMMONS	Son M	S	В	7	AL	
Martha TIMMONS	Dau F	S	В	1	AL	

Source: FHL Film 1254021 National Archives Film T9-0021 Page 139D

	RelationSex I	Vlarr	Race	Age	Birthplace
Andrew TIMMONS	Self M	M	В	72	SC
Gracy TIMMONS	Wife F	Μ	В	60	AL
Ellen TIMMONS	Dau F	S	В	28	AL
Amanda TIMMONS	Dau F	S	В	24	AL
Jackson TIMMONS	Son M	S	В	22	AL
Henry TIMMONS	Son M	S	В	18	AL

Census Place:Township 5, Madison, Alabama

Source: FHL Film 1254021 National Archives Film T9-0021 Page 139D

	RelationSex	Marr	Race	Age	Birthplace
William H. TIMMONS	Self M	M	W	41	AL
Annie TIMMONS	Wife F	M	W	43	AL
John TIMMONS	Son M	S	W	12	AL
Sophie TIMMONS	Dau F	S	W	9	AL
Margaret FINCH	Aunt F	W	W	85	SC
Edwin FINCH	Nephew M	S	W	17	AL
Elvira LYNCH	Other F	W	B	30	AL
George LYNCH	Other M	S	B	11	AL
Lucy LYNCH	Other F	S	B	5M	AL
Lella LYNCH	Other F	S	B	13	AL

Census Place: Madison, Alabama

Source: FHL Film 1254021 National Archives Film T9-0021 Page 139D

	RelationSex Marr Race			Age	Birthplace
George TIMMONS	Self M	M	В	75	AL
Martha TIMMONS	Wife F	M	В	55	VA
Benjamin TIMMONS	Son M	S	В	22	AL
Mary TIMMONS	Dau F	S	В	19	AL
Caleb TIMMONS	Son M	S	В	10	AL

Census Place: Township 5, Madison, Alabama

Source: FHL Film 1254021 National Archives Film T9-0021 Page 139D

	RelationSex Marr Race A				Birthplac	е
James TIMMONS	Self M	M	В	26	AL	
Lillas TIMMONS	Wife F	M	В	22	AL	
Anna TIMMONS	Dau F	S	В	4	AL	
Berta TIMMONS	Dau F	S	В	2	AL	

Census Place: Township 5, Madison, Alabama

Source: FHL Film 1254021 National Archives Film T9-0021 Page 139D

	RelationSex I	RelationSex Marr Race			
Ephram TIMMONS	Self M	M	В	42	AL
Ellen TIMMONS	Wife F	M	В	37	AL
Carrie TIMMONS	Dau F	S	В	16	AL
William BURTON	Other M	S	В	30	AL

Census Place: Madison, Alabama

Source: FHL Film 1254021 National Archives Film T9-0021 Page 139D

	RelationSex	Marr I	Race	Age	Birthplace
Rollie TIMMONS	Self M	M	В	40	AL
Victoria TIMMONS	Wife F	M	В	25	AL
Luke TIMMONS	Son M	S	В	6	AL
Annanias TIMMONS	Son M	S	В	2	AL
Mary B. TIMMONS	Dau F	S	В	1	AL
Aggie TIMMONS	Mother F	W	В	70	AL

Census Place: Madison, Alabama

Source: FHL Film 1254021 National Archives Film T9-0021 Page 140A

	RelationSex I	Marr R	lace	Age	Birthplace
Jacob TIMMONS	Self M	M	В	50	AL
Emmerline TIMMONS	Wife F	M	В	40	AL
Moses TIMMONS	Son M	S	В	20	AL
Louisa TIMMONS	Dau F	S	В	15	AL
Jammes TIMMONS	Son M	S	В	12	AL
Sarah TIMMONS	Dau F	S	В	10	AL
Jackson TIMMONS	Son M	S	В	7	AL
Prissilla TIMMONS	Dau F	S	В	5	AL
Emmerline TIMMONS	Dau F	S	В	2	AL

Census Place: Madison, Alabama

Source: FHL Film 1254021 National Archives Film T9-0021 Page 140A

	RelationSex	Marr	Race	Age	Birthplace
Isaac LIPSCOMB	Self M	M	В	27	AL
Adaline LIPSCOMB	Wife F	M	В	23	TN
Walker LIPSCOMB	Son M	S	В	6	AL
Virginia LIPSCOMB	Dau F	S	В	2	AL
May LIPSCOMB	Dau F	S	В	1M	AL
Catherin LIPSCOMB	Mother F	W	В	70	TN

Census Place: Township 5, Madison, Alabama

Source: FHL Film 1254021 National Archives Film T9-0021 Page 140B

	RelationSex I	Marr F	Race	Age	Birthplace
Jacob HORTON	Self M	M	В	51	AL
Liza HORTON	Wife F	M	В	36	AL
Robert HORTON	Son M	S	В	14	AL
Sachacy HORTON	Son M	S	В	9	AL
Lillie HORTON	Dau F	S	В	8	AL
Fannie HORTON	Dau F	S	В	6	AL
Isaac HORTON	Son M	S	В	4	AL
Jacob HORTON	Son M	S	В	4	AL
Will HORTON	Son M	S	В	7M	AL

Census Place: Township 5, Madison, Alabama

Source: FHL Film 1254021 National Archives Film T9-0021 Page 140B

RelationSex Marr Race				Age	Birthplace
Kinch JORDAN	Self M	M	В	35	AL
Malinda JORDAN	Wife F	M	В	35	AL
Copelan JORDAN	Son M	S	В	13	AL

Susan JORDAN	Dau F	S	В	7	AL
Mike JORDAN	Son M	S	В	1	AL

Source: FHL Film 1254021 National Archives Film T9-0021 Page 140B

RelationSex N	Marr Race	Age	Birthplace
Self M	M MU	63	AL
Wife F	M MU	35	AL
Son M	S MU	22	AL
Dau F	S MU	20	AL
Dau F	S MU	7	AL
Dau F	S MU	5	AL
Son M	S MU	3	AL
	Self M Wife F Son M Dau F Dau F Dau F	Self M M MU Wife F M MU Son M S MU Dau F S MU Dau F S MU Dau F S MU Dau F S MU	Wife F M MU 35 Son M S MU 22 Dau F S MU 20 Dau F S MU 7 Dau F S MU 5

Census Place: Township 5, Madison, Alabama

Source: FHL Film 1254022 National Archives Film T9-0022 Page 141C

	RelationSex Marr Race			Age	Birthplace	
Lewis MOORE	Self M	M	В	60	KY	
Minerva MOORE	Wife F	M	В	45	AL	
Martha MOORE	Dau F	S	В	20	AL	
Francis MOORE	Dau F	S	В	10	AL	
James MOORE	Son M	S	В	4	AL	
Genius MOORE	Son M	S	В	1	AL	

Census Place: Township 5, Madison, Alabama

Source: FHL Film 1254022 National Archives Film T9-0022 Page 141D

	RelationSex Marr Race			Age	Birthplace
Joseph LYNCH	Self M	M	В	42	AL
Jane LYNCH	Wife F	M	В	28	AL
William LYNCH	Son M	S	В	11	AL
Joseph LYNCH	Son M	S	В	8	AL
Liza LYNCH	Dau F	S	В	1M	AL

Census Place: Township 5, Madison, Alabama

Source: FHL Film 1254022 National Archives Film T9-0022 Page 141D

RelationSex Marr Race Age Birthplace
William R. LYNCH
Self M M B 45 AL
Pollie LYNCH
Wife F M B 40 AL

Census Place: Township 5, Madison, Alabama

Source: FHL Film 1254022 National Archives Film T9-0022 Page 141D

	RelationSex Marr Race			Age	Birthplace
Alex TIMMONS	Self M	M	В	40	AL
Prudie TIMMONS	Wife F	M	В	41	AL
Bettie TIMMONS	Dau F	S	В	9	AL
Mary TIMMONS	Dau F	S	В	9	AL
Elen TIMMONS	Dau F	S	В	6	AL

Census Place: Township 5, Madison, Alabama

Source: FHL Film 1254022 National Archives Film T9-0022 Page 142A

 Alex TIMMONS
 RelationSex Marr Race
 Age
 Birthplace

 Trudie TIMMONS
 Self M
 M
 B
 40
 AL

 Wife F
 M
 B
 33
 AL

Census Place: Township 5, Madison, Alabama

Source: FHL Film 1254022 National Archives Film T9-0022 Page 142B

 Nicholas MOORE
 Self M
 M
 B
 57
 VA

 Sallie MOORE
 Wife F
 M
 B
 60
 VA

Census Place: Township 5, Madison, Alabama

Source: FHL Film 1254022 National Archives Film T9-0022 Page 142B

RelationSex Marr Race Age Birthplace **Davis MOORE** Self M М B 23 ΑL Ella MOORE Wife F B 21 ΑL M Coleman MATHEWS Other M S B 28 ΑL

Census Place: Township 5, Madison, Alabama

Source: FHL Film 1254022 National Archives Film T9-0022 Page 143C

RelationSex Marr Race Age Birthplace Peter LYNCH Self M M В 29 AL Anna LYNCH Wife F Μ В 24 AL S Susie LYNCH Dau F В 6 AL Bamma MOORE Other F В 20 ΑL W Sallie MOORE Other F S В 2 AL Wickliff MOORE Son M S В 2M ΑL

Census Place: Township 5, Madison, Alabama

Source: FHL Film 1254022 National Archives Film T9-0022 Page 143D

RelationSex Marr Race Age **Birthplace** Isham HORTON Self M М В 56 ΑL Wife F Matilda HORTON M В 48 ΑL John HORTON Son M S В 16 ΑL S Frank HORTON Son M В 10 ΑL S William HORTON Son M В 8 AL

Census Place: Township 5, Madison, Alabama

Source: FHL Film 1254022 National Archives Film T9-0022 Page 143D

RelationSex Marr Race Age **Birthplace Elsie TIMMONS** Self F W В 48 AL Cassie TIMMONS Dau F S В 19 AL Rollie TIMMONS S В Son M 16 AL

Census Place: Township 5, Madison, Alabama

Source: FHL Film 1254022 National Archives Film T9-0022 Page 143D

	RelationSex iv	narr Race	Age	віппріасе	
Isac JACOBS	Self M	M MU	36	AL	
Betsie JACOBS	Wife F	M MU	20	AL	
Betsie JACOBS	Dau F	S MU	1	AL	
Census Place: Township 5, Madison, Ala	abama				
Source: FHL Film 1254022 Nation	al Archives Film	T9-0022	2 Pag	ge 144A	

Polotion Cox Morr Poss Age

Dirthologo

				_	9	
	RelationSex I	Marr F	Race	Age	Birthp	lace
Elexandre PENLAND	Self M	W	W	58	NC	
Charity C. PENLAND	Dau F	S	W	<mark>24</mark>	AL	
David A. PENLAND	Son M	S	W	<mark>21</mark>	AL	

William H. Timmons was not found in any household in the 1850 census of Alabama. However, by 1860 he was shown in a household of Madison County with his aunt Margaret listed as head of the household. The ages shown in 1880 and 1860 for Margaret are discrepant, which is not at all unusual in census records. The 1860 record indicates that she was born in South Carolina in 1815 or 1811, depending upon the interpretation of the age shown as either 45 or 48. The 1880 census shows that she was born in South Carolina in 1795. She was not found at all in the 1870 census.

6	653	1	Hugh mitchet	8	2					"
7		"	10hn	2	new					
	111	-		51	7.		Farmer	17.600	10,550	Ingine
1	1	19	Juria "	20	1000					da
		*	2/-	15		4				**
1		"	Julia of	16		7				"
	111	115	Jathaniel Grand	11	hu		Munio 1		1500	
	119		Janah & "	1	*					
			Mephon M.	11	m					.,
5		2.00	S Section of the second of the	4	m	1	0.61			
8		-"	Irhn	1	m	100				
7	1/7	115	Margaret & Tynch		7		mone		1500	ld, learding
8	-	6	No H Jimmens	20	, h-		- 11	-		Malana
9	110	110	William Ballan	132	m		Metcher	1		June
	1/3	11	darah "	10	. 2		F. F.			
11		1	James "	13	m		1-1			Levigea
10		1	Catherenes	100	9			3		11
		1	111.	1	1					Alalama

1860 Madison County, Alabama, census page 076: Nancy T. Graham, Margaret L. Fynch/Finch, Wm. H. Timmons (Madison Station P.O.)

The 1870 census shows William with his son John and wife Annie. No marriage record for William and Annie Eliza Timmons was found in the Madison County archives. However, family tradition states that Annie was born in Limestone County, so there could be a marriage record for them there, but it was not found in the state-wide listings or early newspaper notices. Without a marriage record, Annie's maiden surname cannot be ascertained from records acquired to date. This is one of the difficulties of genealogical research, just as mentioned before, when it was not found where Margaret Finch was enumerated (if indeed she was) in the 1870 census records.


ost	Off	Alafama, in: Green G	eor	we	d by me on the	- di	y or	1 11		tu	1	to	ua	1	Re, Aut	19 Mar	0 shal
. [1		-	-		Taxable 5	ton Brists		F1.000	lises.	1	1	1:	7		Crimer	THE PERSON
Market of refusion	1	The same of every press, whose place of whode on the first day of June, 1970, was in this family.		Part of the last	Frederica, Occupation, or Trade of male person, male or Sensie.	-	-	Place of Stock, naming State or Torolory of C. S.; or the Country, it of Soviets birth.	Are of harden bloth.	der of teetje biek.	HERE	THE PARTY IN	-	-	Window deal and dead, lifed, learn, or lifeds.		
1	1	- 1	4	5 6	7	8	0	16	11	12	13	14	1010	817	18	10	20
Þ	0/	Timom Matilda	1	W 4	Leepin; House			- 04				-	1		-	-	_
4	- 1		1000	100				ala	-	4	7	-	1	1	-	1	-
+		Lee Bergamin	1	12.0		2 4	400	ala	-	-	-	-	H	١.	-	1	-
+	- 4	- Mugh	-		Farm Falmer	-		ala	-	-			H	1		Н	-
+					Farm talner			ala	1	-	-	-	1	1	-	Н	1
	04	Bell William				-		ala	-	-	8	-	K	1			-
4	4	Graham Levi	-	dell		-	1120	ala	-	-	-	-	1	4		/	_
+					Reeping House	-	-	ala	-	-	-	-	1	1	-	H	-
+	-				Farm Laborer	-	-	ala	-	-	-	-	K	1		H	-
1					From Labor		-	ala	-	-	-	-	+	×	-	Н	_
2	18	Committee of the commit	-	-	Farm Lolne	-	-	ala	-	H	-	-	1	1		Н	
1	-	- cherilla	1	Xell		-	-	ala		H	-	-	H	H		Н	
4	-	- Scott	4	dell	3137		-	ala	F.	-	3.	-	H	H	_	Н	_
+	-	- cleary		78	-30	-		ala	-	H		-	H	+		H	_
-	-	- Charles	-	48		_		ala	L	L	de	_	H	1		Н	
4	-	Vann Jadan		1	Farm Falore			ala		L			Н	1		Ш	
4	-	Harrison Hugh	12	Male	Farm Laborer		-	Leagie	L	-	0	_	1	1	3.		
4	89	Jones Elisha	48	ellell	Farmer	500	1500	ala		L			1	1		1	
4	-1	- Silvia			Leeping House		-	ala	1	-	4		1	1			
-		- Deline	17	Mode	Farm Labor		_	ala		L			1	1			
2	20	Jones William	12	Mell	Farmer	500	1500	ala		_	A.		1	1		1	
4	_	- Jours	35	24	Luping Homes			ala			2		1	1			J F
4		- cleary	4	2.4			1	ala			6						
4		- Sarahl		7.4				ala			de			L			
	=	Lyuch Louis	23	118	Janu Labora	,		ala			6		T	1		1	
		Theirenon Jelia	13	MA	Fann Laborer			ala					1	k			
		- alexande			Farm Laborer			ala			1		1	×		Т	
3	91	Timmon James	29	dell	Farmer	1900	1500				1	Š	1	1		1	-
					Luping House		no.	ala						1		1	
	11	- Solana			Farm Laborer		/	ala	1		40		T	1			
		- Elle		7.4		100		ala	-	-	i		1	T		T	
		- Myall		11.11		-5		ala	1	T		1	11	1		+	
		- amend	2	21	1			ala	-	1	1		Ħ	T		T	
		- Mayaret	4	21				ala		1	21		1	1		t	
14	90				Leeping House		1	Maryland	1	1	-	-	1	,		1	
	-	- 6.1	8	XX	required lines			ala	1	-	-	1	1	1	100		
5	93	Somewood All	10	17	at Home	20.0	2.000		1	1		1		1	-	+>	-
	13		-		THE RESERVE OF THE PERSON NAMED IN		42.000		-	-	-	120	0	1	-	1	
,		- anne			Leeping House	,		ala	1	-	14	2.	+	4	1000	+	-
7	0.	1. 1 mm		47	Sometic Loward	1		ala	+	-	1	1	H	+	-	4	2
and it	70	Lynch Louis	440	10	Bustile Largant		4	ala	Acres	46.1	6.56		Box 74	111	4	100	Berlin St. Tr.

The marriage records of Madison County show the license for John Timmons to Catherine Quay Finch, but the "T" had been interpreted as an "S", so it was indexed under "Simmons", as are several other Timmons records, just as Finch and Lynch were apparently often confused phonetically. This particular error was pointed out to the officials at the courthouse archives, and the correction has now been annotated.

1404	THE STATE O	F ALABAMA	T.	70
To any of the Judges of	said State, any Justice legally au	of the Peace of said thorised:	County, or other pe	erson 👈
These are to authorise of said County, agreeably of the Clerk of the County		nd Mathain case made and pro y, this 24 day	vided. Given at the	Office 18 3

Notes made of the Madison County marriage records for the Finch family show several early nuptials in the area with pre-arsenal pioneers:

MA	D CO AL	M Roc Index		
	cH, Wm	To Elizabeth Scruggs	6-19-1813	1-112
	John	Sarah Clemente	12-23-1817	1-376
is.		Bally Mc Lahoney	1-30-187	3-149
15	Henry	Sophia B. Maora	12-25-1828	3-587
	John G.	Martha W. Herbert	11-7 - 1831	4-2
15	Ernest	Mary Louise Guston	2-5-1901	26-382
**	Nancy	Wm Danfuth	7-21-1822	3-180
٠,,	Catherine	(1×2)	12-24-1830	3-707
	Mary	Moses W. Dollar	1-12-1846	A4-104
10	Maggie E.	Thos. T. allington	5-3-1880	11-89
		,		




It is known from later census records that Margaret L. Finch, the aunt of William H. Timmons, was born in South Carolina. The Hugh Finch shown above in South Carolina in 1810 had children of the age brackets and quantities to indicate that he may well be the progenitor of the Madison County Finch clan. Other Madison County pioneer surnames are also on the 1810 SC census page, so there may have been a large wagon train from that area to Madison County at some time in the early 1800s.

Date (of Lette	argaret tinch & Etals V3 James tinches Suffer Jeis of Heigh Die	VE tal	(Acr	ministrati cutor ardian
	1000	ented by Attorneys: CASE INDEX TO RE	CORD		
D	ATE	DESCRIPTION	WHERE RECORDED KIND OF BOOK PAGE BOOK NO. NO.		
5	6 60	Pet for sale of slaves.	PR	25	515
5	660	Petto sell Four (4) Slaves.	m	8	75
	60	Necree for the sale of Slaves	11		250
7	1 60	11 " " " " " " " " " " " " " " " " " "	11	11	55%
10	24	any committee to shereff.	m	3	3:
2 5	7 /0	Little Compraise property	16		13
2 /	60	general granted	1	1	/3

This 1860 probate court record index seems to show Margaret Finch as an "infant heir" of Hugh Finch, but the Margaret L. Finch who was aunt to William H. Timmons was born in the 1795-1815 period, so she herself was definitely not an "infant" under 21 in 1860. Likewise, the others named in the index record were certainly over the age of 21 (not "infants", legally), so whoever made the notation on the index record should have written "heirs", rather than "infants". Careful examination of the index shows that the probate court case was actually dealing with a lawsuit between Margaret L. Finch and others versus James Finch and others. Subsequent scrutiny of the actual papers used in the probate court proceedings provided the details of the lawsuit, involving a dispute over the ownership and sale of "a Negro woman slave known as Silva" and her children. The information in the papers supports the conclusion that Margaret and James (and others named in the papers) were in fact all direct descendants and heirs of an older (deceased) Finch – most likely Hugh. Information contained in Probate Minute Book 3 per the index reference shows that Hugh Finch resided in

Madison County, but he never appeared in any census or property records of the courts. However, he was included in the list of debtors or creditors to the estate of John Finch in the 1840s.



Madison County AL Probate Minute Book 3, page 52: FINCH


The Finch marriage records of Madison County (as shown earlier) clearly parallel the probate court case names, to indicate the names of the children of Hugh Finch who moved to Madison County in the early 1800s.

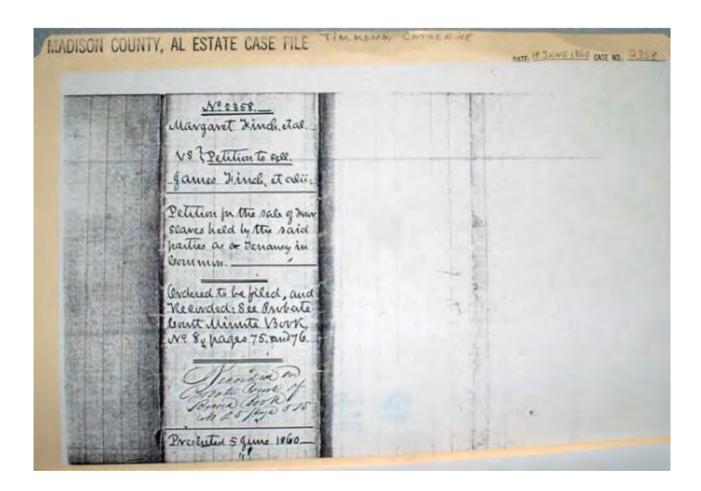
Margaret Finch's probate case file folder of June 1860 (shown below) includes the names of the slaves that she and her sister Nancy (through her husband William Danforth) petitioned the court to order to be sold so that their value could be equitably divided among the several heirs of Hugh Finch (known to be her siblings or their descendants). These heirs included Margaret's nephew William H. Timmons as one of the defendants against the petition. (Apparently, William and the others did not want to sell the slaves in question, possibly out of regard for their faithful service or from fears of seeing them purchased by less caring owners. Still, one wonders why none of the "defendants" against Margaret's petition offered to buy the slaves outright, paying the balance of their value to the other co-owners.)


Notwithstanding the disagreement over the slave question, Margaret lived in William's household in 1860 and would continue to live there until her death in 1899. Even so, she still had William summoned by the sheriff to testify in court regarding her petition to sell the slave Silva and Silva's children in order that their value could be equitably distributed among the owners in common and their descendants. The court ruled in Margaret's favor, so the slaves were sold, but the records of that sale have not yet been separated from within the very large pile of papers in the estate's probate files.


THE STATE OF ALABAMA.

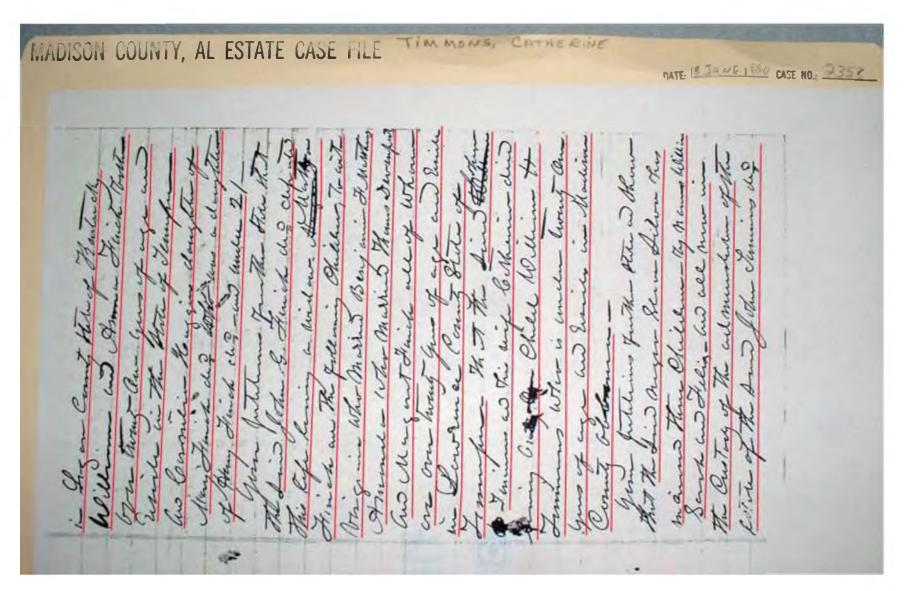
TO ANY SHERIFF OF THE STATE OF ALABAMA - GREETING :
Use are hereby commanded to summon David b. Humphreys, admir do bris
and William H. Timmons, — John Timmons, deceased.
to be and appear before the Sudge of the Court of Probate of Mudison County, at
the Court House in the Town of Huntsville, on the Second alberday in July-
next, to show cause why down certain magno slaves held as a Jemany in Common by Mangavet Junch. Namay Gamparth, and others shall not be, three and then, decreed to be sold
in Common by Margaret Junch, Namay Gamparth, and
others, shall not be, three and then, decreed to be sold
In annum of me proceeds among mose mined merelo.
Herein fail not, and have you then and there this precept.
WITNESS, JAMES H. SCRUGGS, Judge of Probate of Madison County, at Office,
in Huntsville, this Wifth - day of June - in the year of our Lord
One Thousand Eight Hundred and Fixty and in the Wighty Frutt _
year of Obmerican Independence.
Issued the Fifth day of June, 1860
Teste: James H. Song go. Judge D. C.

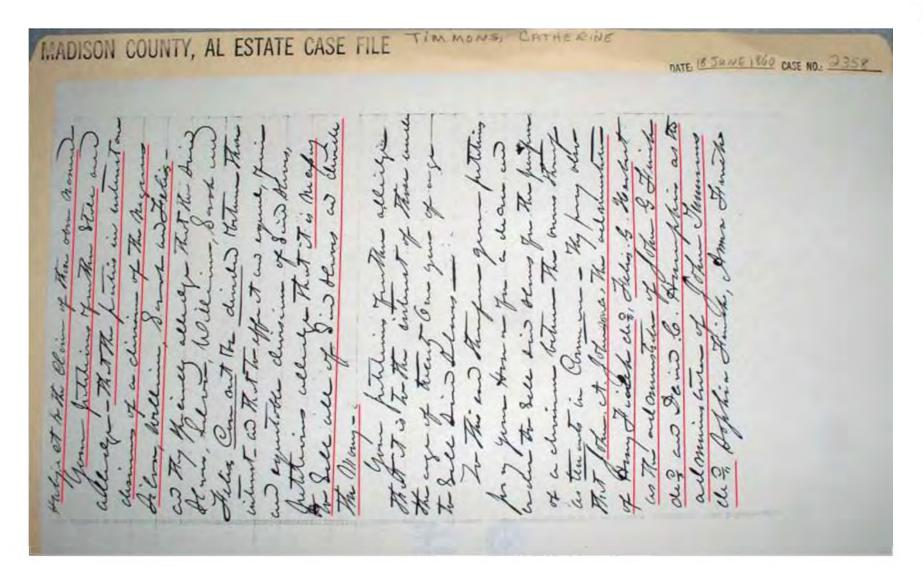


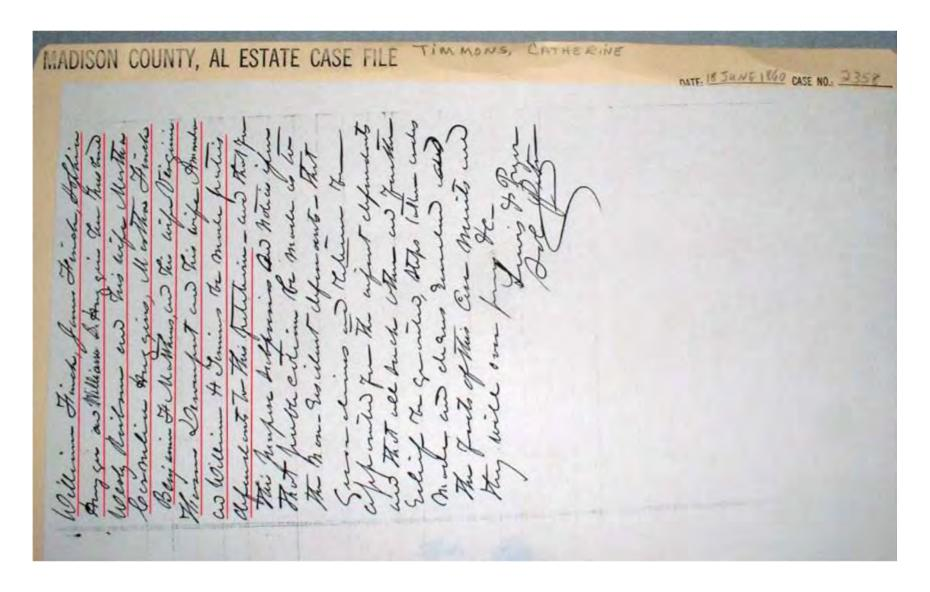






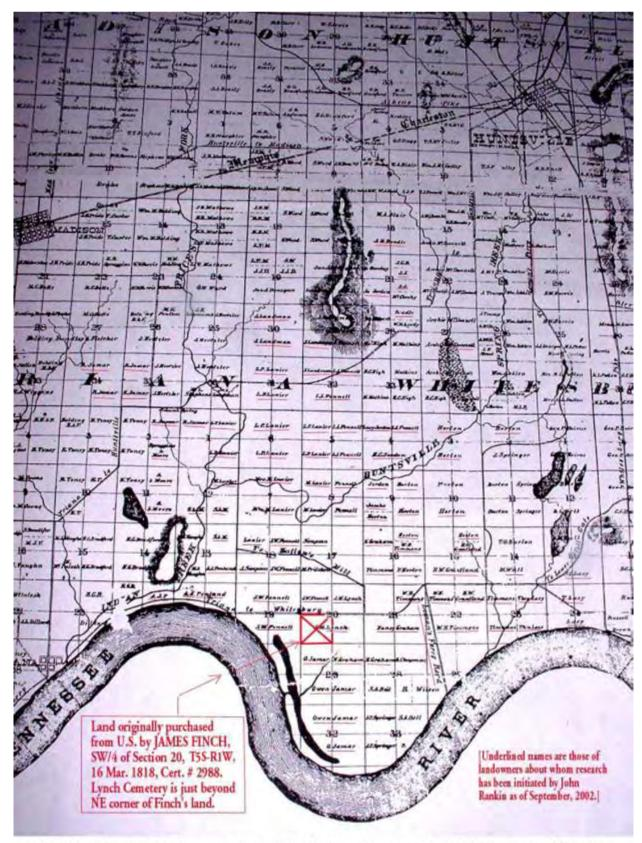




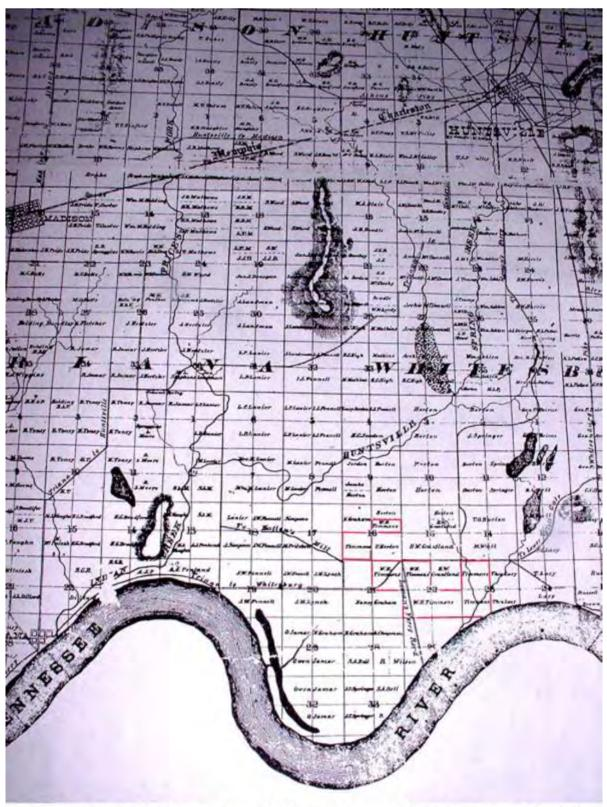


The data included above shows that the children of Hugh Finch that held "property" (slaves) in common ("joint tenancy") included Margaret Finch, Nancy Finch (wife of William Danforth), Henry Finch, John G. Finch, and William H. Timmons as the only living descendant of Margaret's sister Catharine Q. Finch Timmons. The notes made of the Finch marriages in early Madison County further show that there was a William Finch who got married here in 1813. That indicates that he was at least a young adult, if not older. As such, he could have been another sibling of Margaret and Catherine Finch. Since William Finch was not found in further records in the county, he may have died or moved away after disposing of his share of the common "property" – or the property in question (slaves) may have been acquired by the other siblings after William departed. It was noticed in Margaret's petition to sell the slaves held in common that several members of the Finch family who got married in Madison County were living in Tennessee or in Kentucky when the petition was entered into court. Apparently, all of the Finch family lived in Madison County initially (when they got married here), and then some of them moved away.

The 1875 map inserted below shows the land that was owned for a time by various members of the Finch family, perhaps in common. The ownership began with **James**, brother of Margaret and Catherine, when he patented the parcel in 1818 from the U.S. Government. The land is legally described as the Southwest Quarter of Section 20, Township 5, Range 1 West. That parcel of land was owned by John M. Lynch in 1875, or whenever the map was prepared. Records show that John Lynch obtained the parcel of land from Hughy Smith in 1847, per Madison County Deed Book W, page 484. Hughy Smith bought the land from **Henry** Finch and his wife Sophia in 1835, per Deed Book W, page 467. This Finch land was separated from some parcels shown as owned by the Timmons family by about one mile.



1875 Map showing landowners of record in Madison County, AL (Redstone Arsenal Portion)



1875 Map showing landowners of record in Madison County, AL (Redstone Arsenal Portion)
(William H. Timmons land enclosed within red lines above.)

The original ownership of the Southwest Quarter of Section 20 in T5-R1W is shown on the Government Tract Book page inserted below. It reveals that James Finch, as an "assignee" of someone else, purchased the parcel of land on March 16, 1818, under Certificate Number 2988. It is not clear how Henry Finch came to possess the right to sell it to Hughy Smith in 1835.

		1-1	RANGE //	4 "	1
TOWNSH	-	100	RANGE ///		UNTSVILLE
partern of the State	400		an winds made on another	Parts of Auto- Line Control of Springs	1
10/4	19	55697 02000	Lette quality of letter for the seal Holen of	of file his	er terapi
Not hat		150 00	Littleberg Robinson of	Jeds nn	treas.
No a Hill fort		10597	the desileken	linkum	Haban
J N 1/18 .	36	52002	Francis Cords	Lanna	i time
, Sent hall,		35 79 35 79 155 75	White free of	See 15 1132 July 1811	5777 F
South best			Some Aire		_
h North Kelly		15515	Homes Finch ay	L. Mac 15,181	r 3911 -
	21	53789 2979	Edward Rivers as	5 et 2 1811	10
Horth Rest	-	15942	Vote Sevens of Vanne VI Mante	1. 16. jt 28 112. Jeddie 2 1111	12111
Mouth busty		15947	Segment Stores	of 4	m
Var. M. Musty.	+	15747	Level Head	3163 m	111
			ng original land purchas		n AL

The deed executed in 1835 between Henry Finch (brother of James) and Hughy Smith of pre-arsenal lands (See Smith Cemetery, 72-2, Summary Report) was registered in 1847. It transferred the ownership of the SW/4 of S20-T5-R1W away from the Finch family:

```
out FIRTH & Wife,
                                 DUIN JUDERQUEE, made this _ day of _ one thousand
             eight hundred and thirty five, between Benry Fineh
  mareters,
  BODNIE Finch his wife of the Limentone in the Date:
  of statems, of the one part, and mugny batch and John w, Otey of the Other part, Mit-
  poseth; That the said Henry Pinch and Sophie P. his wife for and in consideration
  of the same f six hundred and cifty dollars to them in hand puts, the receipt whereof
  is hereby acknowledged, bath this day hargained, sold aliened, enterfied, and convey-
 at, and by these presents burgain, cell alten, enfects and convey unto the said Burgay
 with and John W. Otey, All that certain tract or parcel of land lying and being in
 we county of Madison and State aforesaid, it being the Bouth West quarter of section
 mered twenty, in township mustered rive, of range one Test containing, one bundred
 and fifty five acres, and sixteen hundredths of an acre, more or less. TO MAYN AND
 myoin, the store described tract of land with the temements and apportenances there
 mate belonging or in any wise appertaining onto the said Magny Smith and John W. Ctey.
 wire and sprigno forever, and the said Henry Finch and Sophia P. his wife, for them
 wives, their heirs, executors and administrators doth serrant and will forever derent
pe title to the above described and hereby granted premines unto the said Bughy feith
and John W. Otey, helve and assigns from and against heavy Finch and Sophia P. his -
eife, and all and every person or persons claiming or holding under them the said Ben-
my Finch and Sounds P. his wife, and also against the lastul title, claim or demant
of all and every persons or persons showsoever claiming or holding by, from or under
the Covernment of the Untited States. IN TENTIMONY EMPROUP, the maid Henry Finch and
topole P. his wife have to counts set their hands and reals, the day and year above
mritten.
                                                  Menry Pinch,
                                                                               (Seal)
figned, sealed and deliver ed.
                                                  Sophia P. Finch.
                                                                              (Seal)
is the presence of
MATE OF ALABARA, 6 THIS DAY perconally appeared before me, F. B. Welson and Thomas
IMPIONE COUNTY. . F. Money, two setting Justices of the Penne, in and for the coun
W sforegaid, the within named Venry Finch and his wife Sophie F. Finch, who acknowled
their signatures to the above deed, on a private examination, separate and epart
from her asid husband, toe said Hophis P. Finch acknowledged that she signed, sealed,
Add delivered, the within deed on the day and year therein mentioned, to the said Mag-
Eatth and John F. Stey, as her voluntary act and deed, freely signost any fear,
breats or compulsion of her musband the unit Henry Finch. Given under my hand and
tal this 20nd, day of Cot. eighteen hundred and thirty five.
                                                                                (Small)
                                              Monroe F. Mones. J. F.
                                                                                (Den1)
. Robert Suntin Jr. Clerk of the County Court of the County of Limestone, and State
I Alabama, do hereby certify that Frederick B. Helson and Monroe P. Mosea shows mass
be signed to the within certificate were at the date thereof, acting Justices of the
thee, in and for said county, and that full faith and credit are due to all their off
tiel acts and deeds as such. IN TESTINORY VARSEDY, I have becounts set my name and
iffixed the seal of sold court, this 30th, day of Howester, 1835, and sixtleth year of
icerican Independence.
                                 (Seal) Test. Sobert Austin Jr. Clark.
  foregoing deed was delivered into the office of the Clerk of the County Crust of then County, in the dister of hisbans, for registration on the trenty sinils day of the county, in the dister of hisbans, for registration on the trenty sinils day of the county, eighteen bundred and forty seven, and was only registered on the same day
                               Jno. S. Chey, Clark C. C
```

Madison Co. Al. Deed Bk W, pg 467: Hughy Smith + John & Cynthia Otey from Henry Finch

The G.W. Jones index of Madison County land transactions for Section 20 inserted below shows the subsequent transfer of the same parcel in the Southwest quarter from Hughy Smith to John M. Lynch in 1847. Until that sale was made, apparently the Finch and Smith parties had seen no need to register the 1835 deed.

			Section 10 Township	South of Range	THE T		on County.	Alabama.		
-	PMS	3 "	DRANTOR	GHANTEN	BATT OF THE PARTY OF	SATE FILES	NEN	35 W &	***	***
	200	3	Species, Postparte & Harry &	Timeson, John	iopa	DELTO:				2 27 20
	172	Agul	Coopie, Phirity	See, Sometan C	1860	15-15		技術	100	BOOK STATE
1	272	Ages	Lee, Leasten 5	Gregory Storage	1540	1000			1000	B B B
1	175	D	George Charles	Factority, Junes 4 fr	1646	0.446	1117	1	THE REAL PROPERTY.	100
1	657	20 1	Finch, Amry & Sophie	Brith, Rogher et id	2567	8 1 1	100	No.	E STATE	100
-	404	2	Smith , dogbyy at al	Spoath, John M	2007	100		HEAT.	Book	HEAD
F-	197	2	Pinsons, John by Ray	Wright, Fillian where	2100	-	7	La la la la la	100	100
ž.	200	2	Dector. Jones by any	wolgnoh, Poko	1660	10	7	100	1770	1000
1	675	D	Griffin, Joseph & C 4	Priffin, William 9	TEBL		1 1 1 1 1	. 7	SHOW	Sep. 1
27	012	57	in , Christy by Marier	Pencell, Jones & Adap	1467	100		9	CHARLES IN	B B B B B
111	275	Avest	low, Charlty by high	Brotley, Joseph & Assume	1669	100		70	No.	SHEE
District .	504	D.	Buddin R o R M Builte P	Warness . Owners F	1062			-	9.153	103
800	680	2	Bell, G = C khels /	Perugan, Surge 2	1/62		1000		1000	100
1	222	0	Addres, Casca	Serugge . Swarge 2	1602		1000	7)	1119	133
2/2	125	2	James A - a Witchest	Scrugge, George ?	1650	4-16-5		1	7	411
10	9	Mitt	Suragga . See F & Jaroh S.	Aghinfrance, Millenes	23/16	41363		7	1	4
ints:	16	2	Sedd, d a C a Sector d	Garages, Searge J	3486	744-1	3,3339	100	1143	100
ME.	103	2	Vennell F a by Afore at a		1085	100	444	7	2111	100
255	製作数	2	Quatre, And A a 3	Servey, Serge 2	21/90	1551			1500	3 569
84	200	Stel	Appunge, Occ F & pailts E		1690	100	0.00	7		254
	295	3	Dgruges . Geo # 4 Sarah #	Quater, Pillies H	1890	1-1-1	9 0 6 60		-	
56	4bt	410	Baragga, Sec F + 2 B	Administ, 4 or	1001	100	3 2 E M	1		-
	200	6.14	Surunga . See 2 4 Earsh 8	froator, Albert 0	3002	-1-3-1-5	7		4	300
With the	114	3		spregion John t	1000		100	200		-
555	104	EI.g	Serugga, Sec P * Sarah S.	tariget, Don 7 à Gamh	1606	100	4	T.	4	
72	339	-	Trantor.* 2 & toma.	Lunner, & L at al	1900	1/1	1 1-1-	100		1
68	297	2		Bacater, Anna A.	1900	10.10	7	5,0340	1	-
61	200.	Mig	Tagier, David E a Die 1	Tarater, big 1 st si	1000	1-1-3	9	11 1000	7	4
66	114	3	Sentuce, J.A.	Landman, Saria M	1902	6453.65	1 2	144 140	-	386
09	454	2	Fabrean, John F h mary I	Lundson , Sqt tile T. al. th	1953	400	4		4000	386
69	404	20	Louise, iris - et al		1901				100	1
7	201	ME CO	Press, C C & Charley	Apacelly, # 2 4 Ar there	1904	1-21		1	1	+1
10	859	9	servese, Am Yasa	Prestor, Albert 9	1902	4	4	1 90	-	
100	485	91	Taylor, Cin L = 2 - at al	Green, Phylotopher 2	1902	1		1000		-
	AEG	50	Liter Telepoor " at al	Taylor . Ole L at al	1900	NE AND	**	100	No.	200
100		2	Spent , & g = genrity	Ganleram, William B	1958	33 20		10 100		

Similarly, the early Madison County land transactions by the Timmons family are consolidated in the index below:

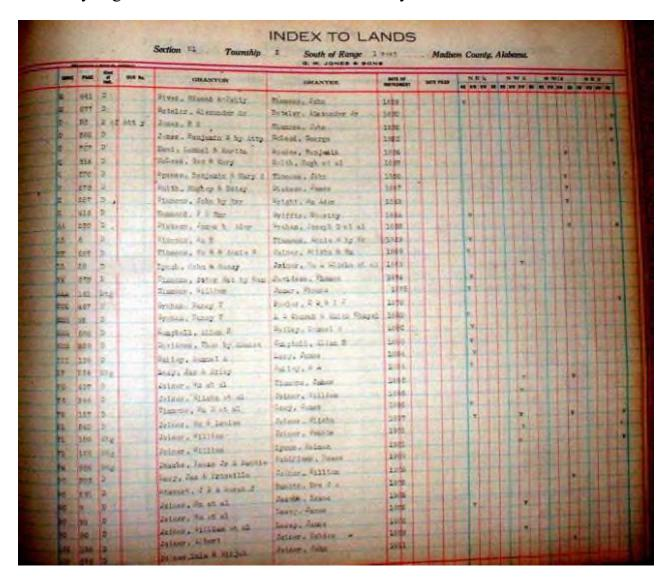
1	100	TO W	HOM MA	DE	OTHER INSTRUMENTS AFFECTING	-	1		-		_	E-1810-1919
30	ENLINE	ANCOUS	OR ITAL	REO PORSTUTEST	MARER		CHETALINE		Part I	FAL P	Premied	Lending or Miles Start Starting
Tomey		Blariche	R		N A Rodgers		Deed	D		15	12 191	7 4 2 2-1
do		al Ben B Ed	2100	R	John W Giles		1 Deed	D				7 1 1 1-2
do		al E- F		P	Andy Coman		Dood	D			500 PH 000	8 R of Way
do		100		Sallie	Herman McCaulley		1 Deed	D			4	8 30 3 2-W
do		O RE	97-11	Sallie	Henry V McCaulley by	Crt	Decree	D				
do		Edmund R			Charles L Toney		1 Deed	D			PC 1 1 1 1 1 1 1	8 30 3 2-1
do		200		Watkips H	Non Age	8	Dood	- 15	isc	300	2 191	8 10 5 2-W
do		Ed		19	John R Witt		Deed				1	
do		Annie L	1	E con	Searcy H Johnson			D				9 Madison
do		+	100	San	R O Mitchell	a	1 Deed	D	100			Madison
do	al	Alice	1	Patrick	The second		Deed	D				12 4 1-W
			-		Joseph Dillard	A	1 Dood	D	1:	21 67	6 1919	Trians
Timona				Va.	The same of the sa			1				-150
do	al		1	Thos Tr	Edward G Kyle		Mg	D		0 7	3 1821	29 4 1-E
do		2-4	Taba	1108 11	Daniel Miller		D of T	D	- 10	L 11	1827	Indef
do			John		Edmond Rivers	al	Dood	D	1	44	1 1829	21 5 1-1
			Jno		B S Jones		P of A	D	bij	0 5	1832	21 5 1-1
60			John		Benjamin Patteaon		Dood	D	13	P 70	1836	
do			John	The Party of	Benjamin Opence	al	Deed	D	- 6	Q 530	1638	28 5 1-W 21 5 1-W etc
do			James		Wm H Timons	al	Dood	D	1000		1000	22 5 1-W 21 5 1-W
do	10.7	Annie E by	Tr)	The second	Wm H Tinnona		Dood	D	L		A. WIL	16 5 1-W etc
do			James		John Lynch	al	Deed	D	L		1.590	21 5 1-W
do	al		VALUE	Wes H	Clement Clay	al	Dood	D			£ 100000	A STATE OF THE PARTY OF THE PAR
do	al		James	alaine and	Wm B Edwards		Leed	D	100	5	1300/6	W side of Public Sq
do	Tio.			Wm H	L C Pynchon	200	Deed				TV-U	15 5 1-1
do	231		100		William H Timons		Dood	9	113		1000	Fackler St Rvl
do			S. Inc.		John D Wandeventer	16		D		19	-	100
do	-	ma E	400 to			1	Deed	D	400		DV06594	19 4 1-1
do				W Z		al		×	343	26	1692	23 5 1-1
do	11		James		Amos Carpenter		Deed	D			1893	75 5 1 W
do		aleb					Dood	D	T1 1000		10000	21 5 1-1
do	801			Later II	A COLUMN TO A COLU		Deed	D				00 5 1-R
do	91	None P				al	Deed	D	102	357	191116	5 1-1
00	-17	lugeno E	-		on Age	1	W-18	Misc	1	162	1911	
	1		Keloster	H	enry lacy	al D	bood	D	107	195	1913	16 5 1-W
40	39	aleb		5	Maie V Miller	D	bod	D .		100	200	00 5 1-3°
do	al C	sleb		0	M Fritz	D	bee	D				thitestury Pike Evi

Madison County, Alabama, Private Land Purchases by TIMMONS.

		er to West	rroperty-"	eers, mortgaced, judgments, lis pe other instruments affecting rea	LESTATE N	lo. 1-	-DIRECT-	-1810-1919
SURNAME	MA	KER	and the same of	TO WHOM MADE	this or settlement	No	or the books	Commission that the Sandylles
2000			SHREEDEWASE.		- Designation	-	N. PR. N.	
Timeone			la .	Edward G Kyle	Aget	D	0 73 1621	29 4 1-2
do		John		Daniel McLeod	Dood	2	0 612 1833	23 5 1-V
do		John		Solomen Spence al	Deed	9	0 611 1833	23 5 1-8
do		John Atty		George McLeod	Deed	0	0 562 1633	21 5 1-1
do	Catherine	John .		John Dardine	Dood	D	0 705 1834	
do	Outberine (John .		Alfred Howell	Deed	D		19 51-9
de	Ostberine	John		William Leegon	Deed	10	2 507 163	
do		Jne		Preston Capebaw	Deed	B		14 5 1-8
do		John by Ear		William Wright Admr	Deed	0	I 287 184	
								And the second
au		John by Exr		da de	Deed	D	X 267 164	
do	Flormon H			George P Beirns	Deed	D	M 36 185	5 1 41-8 - 5 5
do al	Annie E		Wa II	Wit II Domegan a	1 Deed	D	7771345077	8 Steels St Hvi
do.	Annie E		No. II	Wm Joiner a	Deed	0	XX 627 186	9 H 3 LH
do #1	Annie E		Ra H	Richard W Walker	Deed	D	LL 390 189	8 waide Public Sq 1
au			No. 16	Annie E Timmone by Tr	Doed	D	LL 6 186	9 16 5 1-1
do			Was II	do do	Deed.	D	LL 6 166	9 22
			Wa H	do do	Deed	D	LL 6 186	27
do	Access to				1	0	TT 19 187	
00	Annie E		William H Com	Peter Timone	Doed			
do			Peter Est by	Thos Davidson	Deed	0		4 21 5 1-W
do			Va	Thos James	Mrg	D	AAA 161 187	5 Intef
do		Monroe		Thomas Jamir	Wig	D	22 535 187	5 Monroe Timmone Ro
do a	1 Mphraim			Thomas James	Mrg	D	21 554 187	5 Spirmis Timmons N
do			W111	Thomas Jamer	Mtg	. 0	22 115 16	75 Will Timmoon Hoes
do	Andrew			Thomas Jamer	Htg:	0	II 105 187	5 Andrew Timmone Ha
	1	Si ba		Thos Japar	Mtg	D	22 104 187	5 Jacob Timmon Har
do	1000 0	Jules	Wm N	Wa Weeden	Doed	D		T Packier & Grove S
	Anne E	John H				D		12 23 5 1-1
do		Lizzie L	Bophie A				100	
do	Annie E		Mall .	A Salah Anna	1 Deed	D		22 5 5 1-E
do al		Junes John N	Priscilla	William Joiner	Deed	0	76 244 18	
do	Annie E	Linia L	Sophie	James Lacy	Deed	10	16 147 145	6 21 5 1-1
do al		James	Princilla	Elieba Joiner	Doed	0	81 5-0 18	21 5 1-W
de		James Leitie		William Damzels	Mra		SE 237 185	8 15 5 1-W
40	Arrie E		Ba K	Geo Darwin	Deed	0	87 286 150	23 5 14
		Jame.	Princilla	Imac Jacoba	Deed	0	30 10 190	22 21 5 14
4		Lettie James	1	Leo J Marabustz	Died	0	95 51T 196	7 15 5 1-W
4	4	-		Non Age	200	W. p.		The second second
	Rogere R	wit .		J D Askinson	Mig		-	1 20 5 1-2
-	CONTINUED	Lector	S. The	The state of the s	100		1000	THE RESERVE OF THE PERSON NAMED IN

Madison County, Alabama, Private Land Sales by TIMMONS.

The history of the land transactions in the specific area of the Timmons Cemetery is given in the G.W. Jones Section history indexes below:



The cemetery itself is located in the northwest quarter of Section 22, Township 5 South, Range 1 West.

1	- MG	rice	E	THE N	Section 12 Tournship	South of Range 1	West.		on County	y, Alabama.		
-		DIE.	2	-	ORANTOR	SHANTER	MATE OF INSTRUMENT	1971 1942	***	1 .w.	H.WTV.	HEE
ηŧ			D		And the Standage where at a	Africata , St. A	3847			21 M 50 to 2	42 40 50 M	ME AM DE: 10
-		120	5		Time no. on a	Tireren , sanis 2 by Vr	1069	130	1	11111		1
16			25		Vicenta amia i a as a	Cottons , whiche a No. of al	2067					1
T.		25	W		Samurac, un D & Mireha	Grantiana, Strain 2	1674		5	-		
		DI.	Mar		Prolement Justich dur es	64 Ministry in 5	1074		7	BANK N		1
62		25	3		Timmous, Gilles	Poster's Thomas	1070		-	4	113	
H	-		mte.		Srintland, Semry S	Mice. Doblinh et al	1660	100	1			
			150		Agrice of a 1 h August	Fices, Spanys E	1066		1			
ř.	11/2		-18		Martin, Jan o a surgical	Aterious Prochold I M Co	100E	1-1-4			1711	100
1		53.7	324		Also, Realth by Sin at al	No ton, France is	1986	1	Y		1 1	100
BC.	-21	6	Mari	No. of	910cc . F H	Dictos, F a	1868	1500	- 1	100		
			2		Adorton, Jos S by Bee	American Prochola 1 4 Co	1000		-			
P	30	7.	554		-untale, an a mississis	speriate Freehold L = 05	2000		4			
P4.	48	7	D-		POSTÍCIA Producto I E de	ensielr. Ap	1690					3872
H.	35		Ste.		Blook, for a spirania	Sumaia, Printen	2699					SHEE
104	32	5			Sarefilets, Lop 2 Lagues	Persinets, Rosine	1011		-		3500	
214	2.6	6 -	0.0		Firmula , Surane 3	Section Silving 4	1015	100				
124	20	8 1	20		Came, 2 1 a dereb Z	Asserting to . has 2	1012	100	4			
100	30		5		Marriante, Inc & a Morine	Gaza, Porter F	1945	12/0	2			
24	201		30		Crahe, E H = Ollie H	websition. I a Commany	1913	4.74	*		100	
106	813	-	004		Figures, So E by Goo at all		1913	1.0	w	4	*	
po	54	31	Le .		Cychia, Manar A	Mann, 5 & Sunday Coopers	-1200		2	G.C		
240	603		40		Crobs, 5 5 a Clair #	Minds 4 1 American Company	430	100		-	· ·	
IN	-				Grabe, & Salmen & Ollie E	Alson, a d Spirite Survey	- 100				i i	
-	000	3			Ricon, F A langing County	2000	1919			4-	1	4 1/2 5
260	845					-0141404 -0146	1919	+ 1	7			
100	75	12	_		-unon, sul à Sarah 2	Brager Seral d	1019			100	100	
180	77	1	-		Pumish, Phos At al		101	1000		7.		1
56	97		SE.		Found 2 to Line Ly	Asuon. W A Amidne Do	192	100	-	1000		1
41	691	H	to.		-inside Cles & Jim	Fitmen Bros	100			1 100	1	1
41	1	H	te .		Anderson, C.C - Late	Ricon. W & Paratus Company		1 1	4	100	15000	
57	810	1 4	50		Accorded to Facilities	Anderson, 6 0 at al	1 1 15	S 50	101		T.	

The previous insert from the Government Tract Book for Sections 19, 20, and 21 showed that John Timmons was the original owner of the West Half of the Northeast Quarter of Section 21, Township 5, Range 1 West. He purchased that parcel on September 28, 1821. This land was within a half mile of that owned by James Finch. The insert below shows other government land purchases made by John Timmons as the original owner after the United States began on February 2 of 1818 to sell what had previously been reserved to the Chickasaw, Cherokee, and Creek Indians.

MON NOMED & South RANGE / West HINDS
TOWNSHIP 5 double RANGE HUNTSVILLE DESCRIPTION OF THE TRACE. AREA UNITED STATES' TITLE. Date of Robe, Location or Great, Company of the Co
8 of 16% 22 63282 State. Skay 25, 1828
North Kesty 1 . 15820 John Timmons ofer Feb. 23, 1818 524
South Casty 1 . 158202 John Timmens afe Feb. 23 1818 2955 .
South Westy V . 158202 Volon Timmons af Feb. 3 1818 525
Citis Frank of a. 23-56051 North of Jennesse River 1818 2980
3559 00 605 1/1.01
Trace las of say 2 18 186 37 1 148 34 of ald Chickaine Rounday and the
. Two hest of Say 18637 Richard Berryne Feb. 27 118 799
Government Tract Book, recording original land purchasers in Madison Co. AL

John Timmons also patented 1.52 acres, the entire fractional portion north of the Tennessee River, of Section 34, T5-R1W, on February 2, 1818. The details of the 1829 purchase of 80 acres of land in the East/2 of the Northeast/4 of Section 21 of Township 5, Range 1W by John Timmons are shown below. This parcel of land was initially purchased in 1818 from the U. S. Government by Edmund Rives under Certificate or Warrant 863.

	MAD. CO. AL	This Bo	tember 1829
	Deed Book M Page 441		n blk
Good Rives truites This lander	uture made TI	elite H	
Joed Rives of the	dred and twenty	nine Between &	ly One Thousand
Turnons shives of the	County of Davis	lson : +1 1++ 1-	und years & Polly
get and John Temmons of the	olker part, - W	itnesseth: That the	paid Edmond Rend
I may represent	1	my vargained sold	hours de de por
Typocyca wow	- Acce	ween engloss and co	moles mut the so. It I m.
mar all thatcertain Tractot par Itali of Alabama known and d	esignated by the	extentes Number	Country of Madison
124 for East half of North East	tquarter of Ser	ction Twenty one in	Townskin lind
luge one West of the Basis M.	credian contain	ing seventy nine	scres & 74 of an
we in the district of lands	ffered fot sal	e in the Town of I	Cuntsville -
shereard to hold the above de	escribed land, n	ith the tenements a	ud appertenences
thursto belonging or in any wise a	spertaining un	to the said John.	Tummons his
bus and assigns forever: -, Ed	mond Rives & Po	elly Rives for their.	heirs executors and
Amoustrators do warrant and	will forever &	efend the title to t	he above destre
beland hereby granted premises	unto the said	ohn Lumous ke	s news area
usigns from and against Edmo	nd Rives & Pol	eyllives and all	Lower Rives & Polly
suronot persons claiming of a			
spersons whomsoever claining	or helling he	from or render the	Government
- Committee craining	or normy of		

Madison County Deed Book Q, page 530, as shown below provides the details of John Timmons' 1838 purchase of 5 parcels of land, all in Township 5, Range 1W. These 5 parcels were 160 acres of the SW/4 of S21, 160 acres of the NW/4 of S28, 160 acres of the SE/4 of S20, 39 acres of the SW/4 of the NE/4 of S20, and 80 acres of the W/2 of the NE/4 of S29. The first 3 of the listed parcels were initially owned by Lemuel Mead, who purchased ("patented") the land from the U. S. Government in 1824.

Benjamin Spence & wife Te Doed John Timmons

MAD. Co. AL Deed Book Q. Page 530

This Indenture, made this 12th of Feby in the year of our Lord one thousand eight hundred and thirty eight, between Benjamin Spence & Mary Ann his wife of the one part, & John Timmons of the other part (all of Madison County in the State of Alabama) witnesseth, that the said Benjamin Spence & wife for and in consideration of the sum of three thousand dollars, to them in ham paid the receipt whereof is hereby acknowledged have this day bargained sold, aliened, enfeoffed, & conveyed & by these presents do bargain, sell alien, enfeoff, & convey unto the said John Timmons three certain tracts, parcels or quarter sections of land, situate lying & being in said County of Madison & State of

Alabama known discribed as the South West quarter of section twenty one a north West quarter of Section twe_ eight, a the South Bast quarter of Section twenty all three said quarter sections being in lownship five, Mange one West, of the Basis Meridian of said County of Madison, being the said quarter sections patented to Lemuel Mead on the first day of May one thousand eight hundred a twenty four Also, the south west quarter of North East quarter of section twenty, Town-

ship five of Pange one west, containing thirty eight acres a 79/100 a the west half of North tast quarter of section twenty nine, Township five, Range one west, containing the same lying being a situate in the county of Madison a State of Alabama. To have and to hold the above described land with the tenements appurtenances thereto belonging or any wise appertaining unto the said John Timmons his heirs a assigns forever, and the said Benjamin Spence a Mary Ann his wife for themselves, their Executors a administrators do warrant a will forever defend the title to the above described a hereby granted premises unto the said John Timmons his heirs a assigns from a against the said Benjamin Spence a wife all a every person or persons claiming or holding under them the said Benjamin Spence a wife, all a every person or persons claiming or holding by from or under the Government of the United States. In Testimony where of the said Benjamin Spence a Mary Ann his wife, have hereunto set their hands a affixed their seals this the day a year above written.

Benjamin Spence (seal) presence of Reden F Jones

**Mary An Spence (seal)

Mary An Spence (seal)

State of Alabama Mad is on County

Personally appreared before me an acting Justice of the peace, in a for the County of Radison a State of Alabama Benjamin Spence a his wife Mary Ann Spence, a acknowledged that they had signed sealed a delivered the foregoing Deed on the day of its date to the aforesaid John Timmons, and the said Mary Ann Spence, being by me examined separate a apart from her said husband, acknowledged that she had signed, sealed, a delivered the foregoing deed to the aforesaid John Timmons non the cay of its date, freely a Voluntarily, without any fear threat or compulsion of her said husband. Given under my hand a seal this 12th day of February, eighteen hundred and thirty eight.

JP (seal) Heden B Jones

The foregoing Beed was delived into the office of the Clerk of the County Court of Madison County in the State of Alabama for registration on the twelfth day of March eighteen hundred and thirty eight and was duly registered on the thirteenth day of March eighteen hundred and thirty eight.

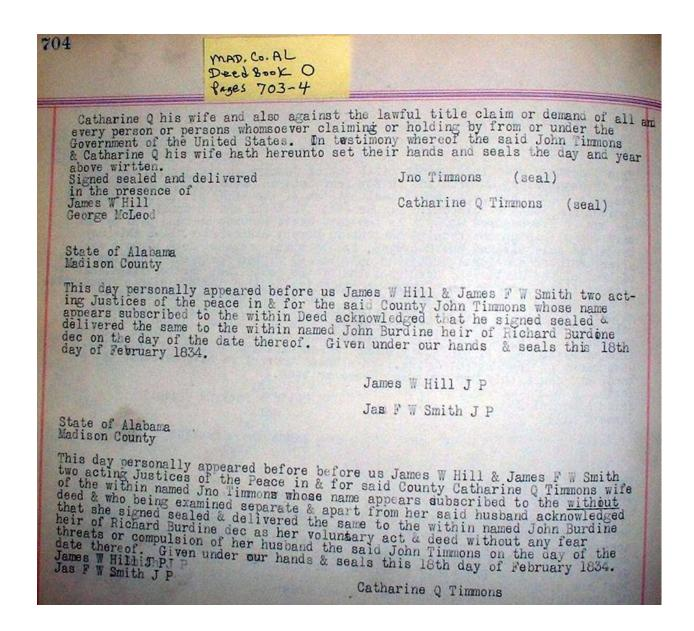
Rich B Purdom Clerk C C

Conversely, the 1834 sale of land by John Timmons and his wife Catharine Quay (Finch) Timmons to John Burdine (son of Richard Burdine, deceased, who was an original owner of government land in the southeastern portion of today's arsenal) is recorded in Deed Book O on pages 703 and 704. This land was bounded in part by the Tennessee River, being a fractional portion of Section 23 in Township 5, Range 1W. The nearby U.S. Highway 231 bridge is built over the Tennessee River at a place known in the 1800s as "Burdine Shoals, which was just upstream from Leeman's Ferry. Leeman's Ferry was located in fractional Section 27, near the location of "Leeman's Bluff.

John Timmons & wife

John G J Burdine

This Indenture made this 18th day of February one thousand eight hundred and thirty 4 between John Timmons & Catharine Q Timmons his wife of the County of Medison in the State of Alabama of the one part and John Durdine heir of Michard Burdine deceased of the other part. Witnesseth: That the said John Timmons & Catharine Q his wife for and in consideration of the sum of Six hundred dollars to them in hand paid the receipt whereof is hereby acknowledged, hath this day bar ained, sold, aliened, enfeoffed and conveyed and by these presents doth bargain sell, alien, enfeoffed and conveyed and by these presents doth bargain sell, alien, enfeoff and convey to the said John Burdine heir &c all that certain tract or parcel of land lying and being in the County of Madison and State of Alabama at being a part of fractional Section number twenty three in Township number five of Range number one west bounded as follows, to wit, beginning at the South East corner of said Fractional Section, thence running North North along its Eastern boundary line fifty seven chains to the Northeast corner thereof thence west along its Northern boundary sixteen chains ninety five links to a Stake, thence South sixty one chains to a corner Stake on the Margin of Tennessee river thence up the same as it meanders to the beginning and containing one hundred acres. To have and to hold the above described Tract or parcels of land with the tenements and a purtenances thereunto belonging or in any wise appertaining unto the said John Burdine heirs &c heirs and assigns forever, and the said John Timmons & Catharine Q his wife for themselves their heirs executors and administrators doth warrant and will forever defend the title to the above described and hereby granted premises unto the said John Burdine heirs &c heirs and assigns from and against the Claim of themselves and all and every person a persons claiming or holding under them the said John Timmons &

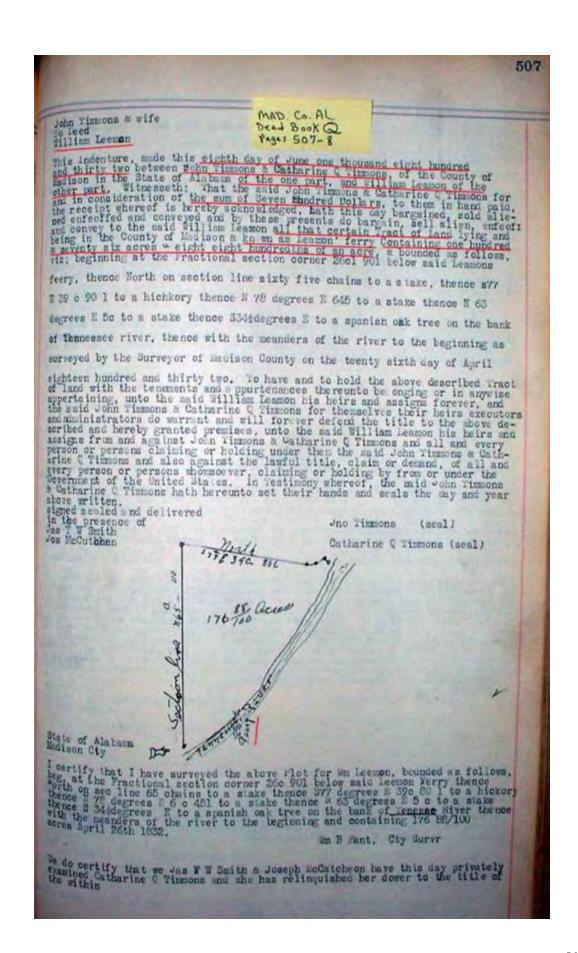


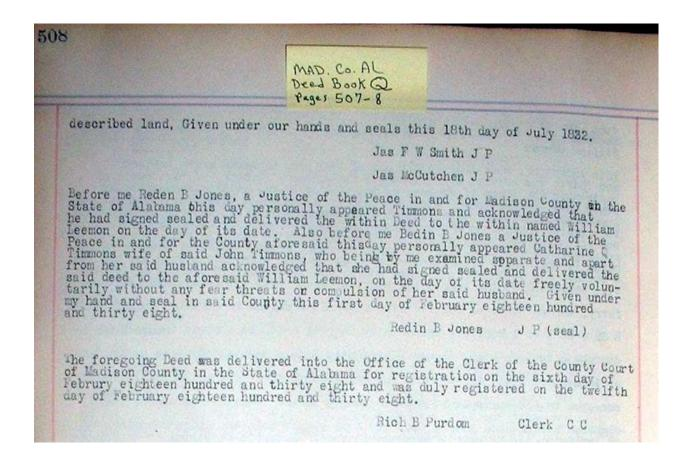
Another example, showing the sale of land by John Timmons in 1842 to Preston Capshaw, is provided below. This 304 acre parcel was in the south part of Section 14, T5-R1W, and an adjoining 22 acre tract previously sold to Alfred Howell within Section 14 was excluded by the detailed description of the bounds.

mber 15 MAD. Co. AL Rich 93. Surdom elker Deed Book T Pages 450-1 I had Timmens of this Inauritire made This of day of Murch one 3 Thousand Eight hundred and forty low between dely Or galan Bruter Cap show 3 Timmon of Badison County & state of alla of the first part and Buston Eapshule of the other part of the County and state aforesaid Withepet that the said John Simmons for and in Consederation of the sum of Stor Thousand o five Kundred Kellars to him formed the recent whereof is hereby actinowledged has this day bargained sold aluned enjoyed & conveyed and by these presents dath give burgain sucation Tothe said Preston Capehaw all that certain fra parcel of Land Encept twenty two acres taken from Lout & corner git ascent of by main road leading to France and soul to Alfred Howell) lying and being in The County of Madison Vetale of Ala Known as the sont part of tractional section Fourteen Township five & Range one west New curry and bounded as follows by beginning at the south East comer of said Ligher thence west in section Line 80 chains To Street corner of said section Theree north 40 chains & 36 Links to centre of west lown Hay of ad section Thence cast 62 chains & 30 Links to the original Line of Madien Goung Thene 535 Eop said Line 670 hours \$50 Links to last boundary Line of said section Thence south 16 degrees west on said section to chains & stanks to place of beginning containing Three hun abred ofour acres & 30/100 of an acre more orders To have and to hold the store asseribed hast or parcel of Land Eneph living two seres sold to Alped Howell as described above with Tenement and apportenances belonging or in any wise apportaining anto the of Partin de apshare his

pers & apigns foreser and The of Solm Summons his heirs Enceuter, & add shaton do warrant & powerer will defend The little To the above due iled & horely granted premises unto the so Buton Capelaw his heirs against himself gall and every person or pe bolding under The of John Simmons and also agains Lawful little Claim or demand of all and wong person or Whomerover Claiming or holding by from or under the Dire. The Une led States In Distining whereof the of Sohn Dommen sents out his hando seal the day & year about Mabana Q Personally appeared before me Sames to Hell an action Busher of the peace in and for it bounty and state John Timmons and acknowledged that he segmed scaled and de foregoing deed on the day of its date to the aferenced Buston les my hand and seal this I'd day of Barch Eigh The foregoing and was delivered into the office of the county of Madison County in The State of allaluma for registration day of Alexanter 1842 and was duly registered on the 218th day of Rich 13 Portom Mee December 1842

The next deed shown below reveals the sale of land to William Leeman by John Timmons in 1832. The wording indicates that the 177 acre tract was already known by the name of "Leeman's Ferry" before the sale. The sketch in the deed even shows the ferry crossing at the river. A Joseph Leeman patented about 240 acres of land in S28-T5-R1W in the 1830s, and in 1837 he patented another 35 acres that lay within Section 33. This latter section is bounded by the river, whereas Section 28 does not include riverfronts. William Leeman was reported to have already been operating his ferry on the Tennessee River "3 or 4 miles below Ditto's Landing" in 1819. That would place the ferry most likely in Section 27. The wording of the deed shown below is somewhat indefinite about the section number, but Section 27, T5-R1W, certainly fits the criteria. In particular, subsequent maps through time have shown the location of "Leeman's Bluff" on the river in Section 27.





It is interesting that execution of the above deed (and others) was officiated by James F. W. Smith, an acting Justice of the Peace. James F. W. Smith was a son of Hughy Smith, a landowner who lived adjacent to John Timmons. Both the Smith and the Finch families, and probably the Timmons family as well, had roots in York County of South Carolina. (See the Smith Cemetery, 72-2, Summary Report.)

The inserts below show pages from Margaret Matthews Cowart's book, **OLD LAND RECORDS OF MADISON COUNTY, ALABAMA**. Mrs. Cowart produced this very authoritative and comprehensive book by using the old Government Tract Book and augmenting entries with records from the office of the Alabama Secretary of State and other sources. It shows that John Timmons was the original owner (he "patented" government land) of tracts in T5-R1W involving Sections 21, 22, 23, 26, 27, and 34. Altogether, the land that John Timmons purchased from the government in T5-R1W included about 1450 acres of what is now the southern part of the arsenal.

```
HUNTSVILLE MERIDIAN
                                                                           1 West
                                                           RANGE_
                                                                    UNITED STATES TITLE
                                                                                                                                            Number of
                        5 South
                                                                                                                     Date of Sale
                                                                                                                                                         Date of
       DESCRIPTION OF THE TRACT
                                               AREA
                                                                                                                                            Certificate
                                                                 TO WHOM SOLD OR GRANTED
                                                                                                                    Location or Grant
                                                                                                                                                         Military
                                                                                                                                            or Warrant
                                             Acres 100ths
                                Section
                                                                                                                                                            Acr
       PART OF SECTION
      Page 54 continued
                                                                                                                       2 Mar 1819
                                                            *School H. H. Lea 20 Oct 1856 Vol. D, p 5
2 Mar 1819
                                              40.50% State
      NEE of SWE
                                               40.50% State
                                                             State
*School H. H. Lea 20 Oct 1856 Vol. D, p 5
2 Mar 1819
 · NWt of SWt
                                               40.50% State
                                                            *School H. H. Lea 20 Oct 1856 Vol. D. p 5
     SEL OF SWL
                                                                                                                       2 Mar 1819
                                              40.50% State
                                                            *School H. H. Lea 20 Oct 1856 Vol. D, p 5
     SWE of SWE
                                   17
                                           631.80
                                              39.48% Nancy [T.] Graham
39.48% Nancy [T.] Graham
                                                                                                                     20 Nov 1854
                                                                                                                                                 21178
     NEt of NEt
                                                                                                                     20 Nov 1854
                                   **
                                                                                                                                                 21178
     SEL of NEL
                                                                                                                      4 Jul 1831
                                              78.97% George Cook
                                                                                                                                                  1461
                                   .
     Wa of NEE
                                                                                                                     23 May 1828
                                   11
                                              78.97% State
    El of NWh
                                                            *River Impts J. & W. Points 1 Sep 1837
                                                                                                                                                   * Чепо
                                                                                                                    23 May 1828
                                   " 78.97½ State
    Wh of NWA
                                                            *River Impts John Ives
                                                                                                                     5 Oct 1830
                                                                                                                                                   · Memo
                                                                                                                                   Vol. 1, p 77
1854 19131
                                                                                  John Ivey
                                                                                                                    Same
                                            78.97% Francis C. Prichard
                                                                                                                     28 Sep 1854
                                  **
    Et of SEt Wt of SEt
                                            78.97% George Cook, Asse
157.95 Charles G. Bowen
                                                                                                                   6 Feb 1819
4 Jan 1834
                                  21
                                                                                                                                                   2853
                                  11
    South West t
                                                                                                                                                   6960
                                  18
                                           650.50
                                           81.31% John Ives
                                                                                                                   26 May 1825
    Et of NEt
                                                                                                                                                   1851
                                  **
                                              81.31% John Ives
    Wi of NEt
                                                                                                                    9 Dec 1825
                                                                                                                                                   1974
    North West &
                                            162.62 Isaac Alexander Lanier,
                                                           Wm. Henry Lanier &
                                                            Burwell Clinton Lanier
                                                                                                                   22 Oct 1850
1 Jul 1831
3 Feb 1818
                                                                                                                                                 14921
                                           162.62 Donaldson Turner, Asse
    South East &
                                                                                                                                                   1307
    Et of SWt
                                  11.
                                           81.31% William Patton, Asse
81.31% William Patton, Asse
                                                                                                                                                   3018
    Why of SWE
                                 310
                                                                                                                    28 Jun 1831
                                                                                                                                                    964
    Page 55
                                  19
                                         586.97
                                                          North and East of Tennessee River
    East Half
                                            320.00 Littleberry Robinson &
                                                           Rodah Horton, Asse
                                                                                                                     2 Feb 1818 . 10045
   North West &
                                           160.00 Littleberry Robinson &
                                                           Rodah Horton, Asse
                                                                                                                    2 Feb 1818
                                                                                                                                                  10045
   South West part "
                                          106.97 Entered Name unknown
                                                                                                                   unknown
                                                                                                                                                unknown
                                                           James Cooper
                                                                                                                   31 May 1831
                                                                                                                                                 657
                                  20
                                           620.62
   Ni of NEL
                                            77.57% Francis C. Prichard
   SEL OF NEL
                                 11.
                                                                                                                                                19131
                                                                                                                   28 Sep 1854
                                                          blank John M. Lynch
                                             38.79
    SWE of NEE
                                 71
                                                                                                                     2 Jul 1855
                                                                                                                                                24423
   North West }
                                             38.79
                                                           Benjamin Spence
                                                                                                                 15 Dec 1832
2 Feb 1818
                                 11
                                                                                                                                                  5838
                                           155.16
   South East &
South West &
                                                          James Cooper, Asse
                                 n.
                                                                                                                                                  1486
                                           155.16 Lemuel Mead
                                 11.
                                           155.16 James Finch, Asse
                                                                                                                   2 Feb 1818
                                                                                                                                                   992
                                 21
                                                                                                                                                  2988
                                                                                                                 16 Mar 1818
   Et of NEL
                                           637.89
                                           79.74 Edmond Rives, Asse
79.74 John Timmons, Asse
   Wh of NEt
                                 11
                                                                                                                                                   863
   North West &
South East &
                                                          John Timmons, Asse
Samuel V. D. Stout, Asse
Benjamin S. Jones, Asse
Lemuel Mead
                                                                                                                    2 Feb 1818
                                 11
                                           159.47
                                                                                                                   28 Sep 1821
                                                                                                                                                  2964
                                 .111
                                           159.47
                                                                                                                                                   824
    South West t
                                                                                                                     2 Feb 1818
                                 110
                                                                                                                                                   770
   Page 56
                                           159.47
                                                                                                                  21 Jun 1831
                                 22
   Et of NEL
                                                                                                                                                   104
                                           632.82
                                                                                                                     2 Feb 1818
                                             79.10% State
                                                           *River Impts Hugh Smith 27 Mar 1830
                                                                                                                                         *Mcmo
                   Information in script appears on the copy from the office of the Secretary of State of Alabams.
                    FACING PAGE

FUND

STATE TITLE

WHEN CONVEYED

WHEN
       38
OLD LAND RECORDS OF MADISON COUNTY, ALABAMA by Margaret Matthews Cowart
```

TOWNSHIP 5 SO	TRACT	AR	EA	ANGE1 West			
PART OF SECTION	Section			UNITED STATES TITLE	HU	NTSVILLE N	EDIDIA
			rading	TO WHOM SOLD OR GRANTED	Date of Sale Location or Grant	Number of Certificate	Date of
Page 56 continu	22	79	101		or Grant	or Warrant	Militar
M2 W-			105	State			
				River Impts J. Scarbroug and John Simmons, Asse 2 John Timmons, Asse	23 May 1828	3	
North West &	11	158.	204	John Timmons, Asse 2 John Timmons, Asse	0 Nov 1834 M	of Her	
South East &	- 01	158.	203	John Timmons, Asse John Timmons, Asse	A = 1	0 S NEW	mo.
	23				2 Feb 1818 2 Feb 1818	52	4
Entire Frac N o	f R.	2011	51	The state of the s	4 Feb 1910	296	
	24						
Frac E of Bdry	11	186.	37 We	st of Old Chickasaw Bound eroy Pope Bound	2 Feb 1818	298	0
Frac W of Bdry	-11				ary		
Page 57	26	2.	64 No	rth as murdyne	17 Jun 1812 2 Feb 1818	66	2
Frac N of R	27	2.1	54 T	oh- mi rennessee River		79	9
Frac Sec N of R	n'	332.			2 Feb 1818	52	6
	28	650.	46	ohn Timmons, Asse	2 Feb 1818		
Et of NEt		81.3	31 S	tate			6
Wh of NEE	30	01 -	*	River Impts J(orI?) Leeman	23 May 1828		
ng or the		81.3	IL S	tate	25 Jul 1830 23 May 1828	*Mem	0
North West 1	31	162.6	2 L	River Impts J(orI?) Leeman	n 26 Jul 1830	*Mom	0
Et of SEt	**	81.3	1 J	ohn M. Taylor	2 Feb 1818	10	
Nh of SEt Eh of SW社	**	81.3	1 30	oshua McCutchen	16 May 1837	1149	
07 OL 24-7		81.3	7 9	cate	13 Jun 1834 23 May 1828		4
			n'i	River Impts J(orI?) Leemar	21 Fab 1000		0
n c	0		V	elso John S. Napier 1 Dec	1846 E4 06 S	W	
N of SWh	199	81.3	1 St	ate	23 May 1828		
age 58	29	628.3	2 %	River Impts Alex. Ross	16 Aug 1830	*Mem	0
of NEX	11	78.5	4 St	ate	23 May 1828		
IL of MP1			wh	liver Impts J.B. Finley	18 Aug 1830		,
ly of NEX		78.5	4 St	ate	23 May 1828		
			W. H.	liver Impts John Harden(H	ardee7)20 No	v 1832 *Memo	
orth West 1	96	157.0	8 Au	stin L. Sands, Asse	2 Feb 1818		
			#T	he following patent issue	d for NWk 9-	25-42.	
			e.	atent No. 1114733 based o stem Certificate No. 1096	n Huntsville	Credit	
			Au	stin L. Sands". See lett	er Secretary	of Stat	e
Outh P			12	-11-42.			
outh East &	"	157.0	B Au	stin L. Sands he following patent issue	2 Feb 1818	1102	
			II D	stoot No 1114734 based of	n huntsville	CLEGIL	
	4		Car	stom Corrificate No. 1102	(Prior) in	ne name	
			of	Austin L. Sands". Letter	e Secretary	of State	
outh West &	**	157.08		ted 12-17-42. stin L. Sands, Asse	2 Feb 1818	1103	
	30	137.00			1113541, b	ased on	
			Hu	n March 23, 1942 Fatent on ntsville Credit System Cer rior) issued in the name of	f Austin L.	Sands fo	or
Te/servet	14 0000		on the	copy from the office of the Secretary of	State of Alabams.	The same	
*FACING PAGE	FUND	STATE	TITLE	WHEN CONVEYED Number of State WHERE Transfer or Conveyance VOL	and address of the last of the	Cita	39
	- Onto		CONVEYE	Transfer or Conversion Volume	The state of the s	70	-

PART OF SECTION Section		AREA Acres 10	Oths	UNITED STATES TITLE TO WHOM SOLD OR GRANTED	Date of Si Location or		Nu	VILLE ME mber of rtificate
			-		Jan Grant		or	Varrant
Page 58 continu	ed							
				the SW% of Sec 29, Townshi	p 5S,	Range	1W	
			13	Huntsville Meridian, Alaba 157.08 acres". (Letter Sec	ma, co	ontair	ning	
			- 3	dated April 2, 1942.	recar	OI :	state	
	30	249.96		orth and East of Tennessee	River	-		
Entire Frac Sec	11	249.96		Austin L. Sands, Asse			318	109
	31	103.85		orth and East of Termongee				
Entire Frac Sec	20	103.85		Austin L. Sands, Assn	2 1	Feb 1	818	109
Page 59 Frac Section	32	601.93	IN	orth of Tennessee Miver Austin L. Sands, Asso	2 1	7-1 1	010	100
rac section	33	513 38	N	orth and West of Termanae	Pivo	eb 1	219	109
NE% of NE%	11	35.00		Joseph Leemon		Feb 1	837	1119
NW% of NE%	-	40.00		Thomas January		Feb 1		1187
St of NEt	"	50.38	1	Wm. G. Jamar	30 .	Jan 1	896	3932
Et of NWt NWt of NWt	11	77.70		John D. McCutchen		eb 1		1187
SMF OF NMF.		38.86 38.86		John D. McCutchen		lov b		669
SE Fraction	11	68.00		John Davis McCutchen Joshua McCutchen	25	Jan 1	333	595
SW Fraction	11	164.59		John D. McCutchen	13 (Nov 1	818	270
	34			orth and West of Tennessee	River	-	510	
Entire Frac Sec	11	1.52		John Timmons, Asse	2 I	eb 1	318	52

In addition to managing his extensive land holdings, John Timmons served in various public capacities. The page image below from Pauline Jones Gandrud's **ALABAMA RECORDS** extract of the Madison County Chancery Court files shows that John Timmons and his neighbor Hughey Smith were appointed as Election Supervisors for the Ditto's Landing precinct in 1823. That same page shows a Robert Finch / Fench as being licensed to sell "spirituous liquor" in July of 1823. It is not known whether this Robert Finch was related to John Timmons' wife, Catharine Quay Finch.

(Min. 1823)

- Page 91 July 29, 1823. FENDALL CRUMP vs. WILLIAM PATTON as admr. of
 LITTLEBERRY ROBINSON who, in his lifetime bound himself to sell
 and convey the quarter section of land bounded east by MRS.
 BATES south by GEORGE MOSELEY and west by JOHN P. POWELL, on
 which DANIEL LONG then lived.
- Page 103 July 28, 1823. Licensed to retail spiritous liquor: THOMAS M. EDDINGTON, KINCHEN MASSENGALE, THOMAS JOHNSON, ROBERT FENCH (FRENCH or FINCK?)
- Page 104 WILLIAM B. MCCLENDON, GEORGE KELLY.
- Page 106 July 28, 1823. Petition filed by ARCHIBALD FLOURNOY, HANNAH
 SHAW, JOHN B. ROGERS as admr. of JOHN FLOURNOY dec'd. and JACOB
 K. SCOTT, legatees under the will of JAMES FLOURNOY dec'd. for
 division to be made by JOHN VINING, admr.
- Page 110 Ordered that the following persons supervise elections at the different precincts in Madison Co. on the first Monday in August next.

CHANCERY COURT BECORDS, NOTATIONS

At Huntsville: RUFUS C. RATHBONE, SAMUEL MITCHELL, WILLIAM W. HARRIS.

Hazel Green: ROBERT ERWIN, JOHN A. ACKLEN, RICHARD COTTRELL.

Meridianville: JOSEPH STEELE, CAPT. WILLIAM HARRIS, ROBERT

CLARK.

Leonard's: WILLIAM EDDINS, GRAVES BOULDIN, STEPHEN BILES.

Farleys: SUGARS TURNER, THOMAS BASS, THOMAS TURNER.

Trianna: WILLIAM A. SLAUGHTER, THOMAS LOVE, THOMAS ARNETT.

Ditto's Landing: SAMUEL LESLEY, HUGHEY SMITH, JOHN TIMMONS.

Brazeltown: JOEL RICE, JR., JAMES EDGE, STEPHEN DEBOW.

Griffins: ROBERT STEWART, STEPHEN MCBROOM, GRANT TAYLOR

Hillsborough: ARMISTEAD JONES, WILLIAM GRIFFIN, ROBERT WALTON.

Another example of the prominence of John Timmons in the community was his appointment in April of 1839, along with Hugh Smith, to be an "Overseer of the Poor in the muster beat commanded by Captain Ballinger". These appointments were made by the "County Commissioners of Roads and Revenue" to men chosen to provide for widows, orphans, and otherwise indigent persons in their areas of responsibility.

Ordered that Dough Smith and I shinger

152 brace that Andrew I Middleton be appointed overeingth

to open the new road from Vienna to bobbs Brits established on the

petition of James, M' Kewn vice Istack H. Nance nemoved which

Noad is considered as belonging to the third grade

Ordered that Court ber augurneds

I'm, C Thompsons

MAD. Co. AL

Court Minutes

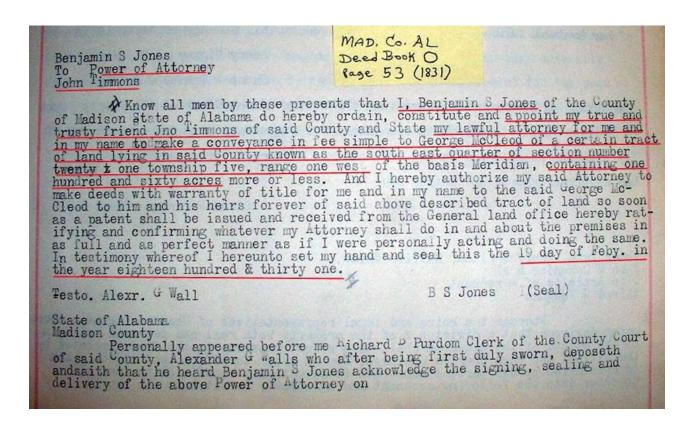
1831- may 1244

2832-283

The page image below shows where the Commissioners Court of Roads and Revenue reimbursed \$10 to John Timmons and Hughy Smith for 6 months of care to the 13-year-old "deaf and dumb" boy of Nancy Walker.

Who State of Habrina Ala Tom of the Commissioners Court of Roads and Retinue A Whadison County in law State Ligar and Tull at the Court House in The Found Hunter the in Lain County on the felling Thomas thing The Sevent with day of august in Theyer our Lord any thousand Eight hundred and forty and of american Independance The six Sift Mar a Tresent the Stenoralle Sim 10. Thompson Judge of The Country Court of said County ling Stoke our Benjamin Salter Ordered That The County Treasurer pay to Bur well Lea of Said Soundy Linky dollars for the Support Main Command of his three in land daighters during The Second quarter of Theyen Tighten hundred and forthy-Orward that the Country Freasurer pay to dichard B. Tindom block of the loverty court If Said County hunty find dollars his Limian allowance for Thoffices Corriers Ordered that the County Treasure pay to berty A Kavanaugh Theriff of Sain County Tumbyon dollars his semianuel allowance for Exoffice Sorrices -Ordered Shat the County Iseasurer pay to mille IN I Brum Close of the Cercuit lourt your Caunty Tunky fire dollars his Semianual allow and for Exoffices Dervices Brews That the County Trescore pay to John Lines one and Highy Smith tim dotters for six morting to I the them appropriates to the dapport of dancy haller Deap & Burnt Berg who is about thisture general of


Another measure of the trust and esteem held by John Timmons in the community was record below, where he was granted Power of Attorney by Benjamin Jones in 1831 to sell a quarter section of land to George McLeod, another pre-arsenal pioneer.



The careful consideration for the provision of others by John Timmons is shown in the detail of his Last Will & Testament, as given in the inserts below. The first-inserted version of his will is in John Timmons' own handwriting. However, it was difficult to read (faded and on thin paper that bled through the image of the writing on the opposite side of each sheet), so the version transcribed into the Probate Court record book is also shown immediately afterward. It is somewhat easier to read.

In the same of less Amen of othe Samuel the ty of madions and Mit of Alabame of de-Went to water there my last will and Sistemente en en fillen I give and bequiet to my den Hellan Mardie Timmens who was been on the soday of August 1839. He saleloof say son Co persona C Estate, and this my week that he reason a good plans Trog Richeredor control. I gird and begrowth to Margont Princh a Suppl during her sultino 6 hip timo, it is any wish that my plantation be heptrop verthouted as it new is and that Margaret Sirah natorio possessing any de elling house fronte te and how alings of my don William long and my Executived may the the It Consistant with the interest of my Estato yelled, -Agricand bequett to Mughy Freich Ywife a Support during their notione befolind outof my Estate, after the restrict the Hogse Girl delia who was foundhand with money lift by Samed Frak for their use is expended, -To and ocher law ful him who were they may ho it hogert to wak the down of one dellar. It is my wish that all morned collected or tours en brude notes er obligations now in my presession or that may be down my Estate herrafter Shall be placed in chem Want or duch dato place of definit as my executors may delict according to their best udment tabelity until my don arrives at the ago of beenty one when ho is to received the clame with all interest and proceeds thereone

Should my dow William die without hein, or in case to and his hoirs Should all die wish my property decided equally between Houston H. Low So how Simpson Henry M. Hall and John Hardie or their heard, I do horly appoint by beloved friends Houston Executor of this my last will testament Deser under ling hand and his 30 day Colober 1845 Melenfs Mr. Timmons J. Capshaw gurgo m Lead The Stan of Maloure Coffeend Court of facison County Heremberrans This day the last Mill and Destament of Sohn Simmenglate of Said County decented Coming on for frelate and the escention There pling duly preventy the baths of Breston Copybano und flenge A leed the of the dal sorting things set theutet who and no the things defree one day hat they Sale History Subsent this Marnes in the forwerse of each other and in the Contine of Sain festator, is ordered to be resorted (fee Minute Ito W' M Jaget) (Purduant to raid order, Said Min Stavas ruly wender on the Bisk of Cotober 1016, for Sophand Olicon Tota Ve 12 Page je Velay. Det for. M. Ougaroce



In the name of God Amen. al dela dimonent the County of Madison and State of Alabania of sound Swind, do make this my last Will and Sestament in manner Gollowing. let , I give and bequeath to my Ion Milliamo Hardie Tim mond who was born on the 22 md day of August 1839, the whole of my real and personal estate, and it is my wish that he sec ive a good plain English education. 2" a glive and bequeath to Margaret Finch a support during her natural life line, it is my wish that any plantation to theft up and Cultivated as it non is, and that Margaret Finch retain possession of my drelling house furniture & and have charge of my son William as long as my Executors may think it consistent with the interest of my tetale and child. 3. I give and bequeath to Hughy Finch and wife a support during their natural life time out of my letale, after the value of the Holes of the negro girl Sylvia, who was purchased mithe covering Left by Somed Finch for their use is expended. 4th To my other langul hurs mhomsourer they may be I bequeath to each the sum of one dollar. 5th. It is my wish that all moneys collected or received on bonds, notes or obligations non in my propersion, or that may be due my Estate here after, shall be placed in some Sank such safe place of deposit as my Executors may delect according to their best judgment and ability, until my son arrived at the age

of threnty one, where he is to receive the Same with all interest and proceeds thereon.

Ith. Should my son Millians die mithout heirs, or in case he and his his should all die; I wish my property divided equally be torum Houston Ho Lea, John Simpson, Herry Mr. 16 all and John Hourdse or their heirs.

It I all and John Hourdse or their heirs.

The I do hereby appoint my beloved friends Houston Ho. Lea, John Simpson and Berny Mr. Hall Executors of this my last Mill and Jesta ment.

Given under my hand this 30th day Militals

I wan 1845

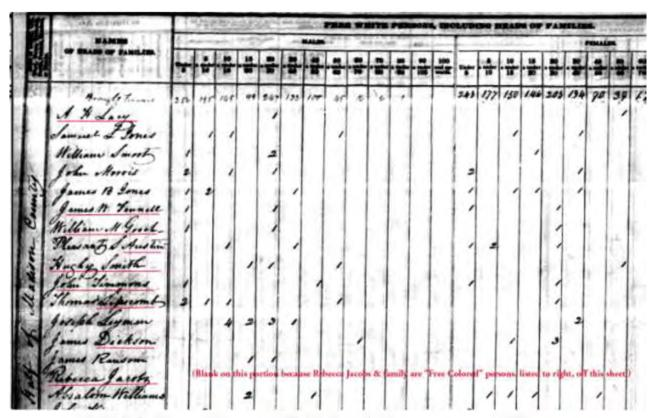
Miliufs Signal Inc. Simmond

I Rapsham

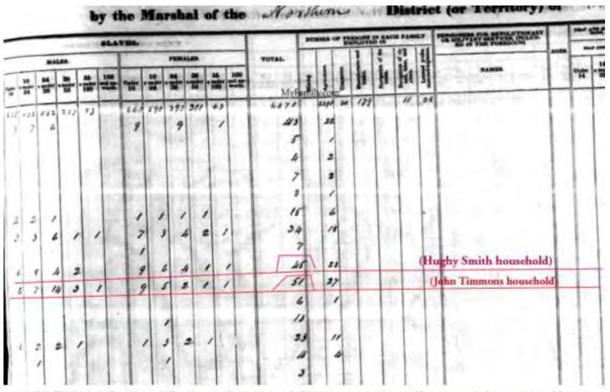
George M. Lead

Ol. Boond

While John Timmons provided well for his family, relatives, and community within the culture of his times, he was in fact a slave owner of the Old South. The slave count on the Timmons plantation was shown in the 1840 census (on the right hand page extension), inserted below. The page is marked with red lines to show the slaves of both Hughy Smith and John Timmons. Both men were among those with the larger plantations and slave counts in the county.



1840 Madison County AL Federal Census, page 163 excerpt




1840 Federal Census, Madison County, Alabama, page 163, Slaves and Summary Sheet.

While Houston H. Lea was in 1848 the Administrator of the estate of John Timmons, as shown by the document below, Dr. John Hardie was the initial legal guardian of John Timmons' orphaned son, William.

344	1
Friday January 14th 1848	-
dent privately for the year 1848 and report of	he
some to the next term of this bourt there age	tr.
dent privately for the year 1848 and report of same to the next term of this bourt there are controver morning ten 6: elock. Saturday January 15th 1848 leourt met pursuant to adjournment.	A STATE OF THE PARTY OF THE PAR
Landriere Marinery Leve Co. Novem.	- WERE
Saturday January 15th 1848 Leourt	4400
	444
James Dicksons Admr 3 Petition for Tet	The same
1. VS 3 Celition for Fit	le.
John Limmond alleutor & super the Veletion	2 12
William Wright Administrator gall and Sing	zular
The goods and chattele rights and credits who	ep
were of James Hickson late of Raid County of	leed-
to compel obouston to hea Executor of the	nee
will and Testament of John Timmons late of	At title
interest and claim which the said John to	arent and
deceased, had in and to the following dese	rived
tracts or precell of land bying and being	inthe
leventy of madism and state of flatama,	tr
wit The South West guarter of Section twent	y and
and the north West quarter of Section twentyl	loght
and the South East quarter of Section twenty	Parat
three quarter Sections Deing in Township fire	no she
ane west, also the South tweet quarte of the	e. s pe
Range are West and the west half of the Do	orth
East quarter of Section twenty nine Township	
Fine Paras Brayer + + + + the said William	m.
Mi Wright Administrator as africaid, Mit	accom
by ant source that Tublication be made in in	
Almoerat anewspaper printed in the town of	
Countrille for three months requiring all file	us.
mullille en the betale of ball form union	
deceased as agreea id to be and appear before	ty
the Judge of the arphans bourt of said bour	1

William was born August 22, 1839, whereas his father John Timmons died on November 1, 1845, when William was only age 6. The document below shows that Dr. John **Hardie** was guardian of William **H**. Timmons (the "**H**" is for "**Hardie**") in 1847, but the following document shows that guardianship transitioned in 1848 to John Simpson. Oddly enough, that document also shows that John Hardie had been executor of the will of John Timmons, whereas the document immediately below shows that H. H. Lee (Lea) was executor of the will in 1847, as it accounts to H. H. Lee for the expenditures of the estate on William H. Timmon's behalf by Dr. John Hardie. Note that some of the funds were paid to Margaret Finch, who lived with William (she was his maternal aunt) and managed his household.



THE STATE OF ALABAMA.
Orphono Court of Mulion County, Brug Trees Vern, 1049
Be it remembered. that on the 2d Monday in may 1848, before said court, comes the Ifferder content of the medital state who was the man the product of Mollison of Justice of the Clerk of said court for final settlement, may be taken, audited, examined and stated, and allowed: And on Mellian of Justices by his proposed on Justices of the Court and Justices of particular for Justices of the Court and Justices of the first of particular for Justices of the Court and Justices of the first of particular for Justices of the first of the f
and touble presented for another throughout the Terton mid-forth, and having audited and examined said
account, together with the vouchers therewith filed; and having heard new exceptions and objections to
the same; said Court proceeds to state said account: Whereby it appears, that said
is chargeable with the num of fine hundred dallows
Dollars, and we entitled to credits (as shown by
vouchers numbered from one to inclusive) to the amount of Thace heredowl or u
Sum 5 four - and 1/100 Dollars; leaving a balance
against sid markion of our humand and soverily
fin a 23/100 Dollars-
It is, therefore, ordered and deereed, that said account, thus stated, be allowed, and that the same be filed
and recorded.
Ean C Bettymoseci

John Simpson was appointed guardian of William "Hardy" (Hardie) Timmons on November of 1848, per the document immediately below. The document that follows it shows that John Simpson's guardianship continued through 1860, when William Hardie Timmons reached legal adulthood.

Mnow all men by these presents, That we
om xompron Welleand length from towns
and this place Lang
The state of the s
Miller Standard In
are held and firmly bound unto Educard 6 Biles
County Court of Madison county in the State of Alabama, and his successors in office, in the
payment, well and truly to be made, we and each of made bind dollars, to which
heirs, jointly and severally, firmly by these presents: Sealed with our seals and dated the eighteen hundred and forty.
Now the condition of the above obligation is such. That whereas the above bound
Lui Dina Lui Anna Anna Anna Anna Anna Anna Anna Ann
of William Harry Timmers infant child of Men Viennengen
Now if said dollar desuperen shall well and truly perform all the
duties which are, or may be by law required of here as Guardian, then the above obligation to
be void-else to remain in full force and virtue. Witness our hands and seals the date above written.
WITNESS:
MAS Burne Ithen Simpen.
Din Dispen.
(1) > (1) M
The share of the state of the s
James Furt +
T' & Thurst
Timo. Lary

Democrat Office, Huntsville, Ala. M. Guard of Must Timmons, Inf. of Schnolimmons 1860. CO S. WITHERS CLAY, = = Tr.
Aug! 29 To Advertisement of final cettlement of said quartimetip - 254.31. \$4 00
Rect Seft. 17, 1860, of Sohnelimpson, Guardian of Must. Timmons, Hour Dollar, in pay w. of the abuse acc. 5. Atther belay.

The estate of John Timmons, father of William Hardie Timmons, was owed debts from many of the prominent citizens of the area, as well as by others who were not so well known. The outstanding debts are shown in the pages which follow. Note that both John Hardie and John Simpson were among those who owed debts to John Timmons. His neighbors James Dickson, Hughy Smith, and Pleasant S. Austin (a son-in-law of Hughy Smith) also owed debts to the Timmons estate, as did John's in-laws, Mr. & Mrs. Hugh Finch. Samuel C. Grubb was a debtor to the estate, but later records will show that John Timmons likewise owed an outstanding debt to Samuel C. Grubb.

It was also noted that James Cartwright owed a debt to the estate, and this man was another pioneer of the pre-arsenal lands, according to early land records. James Cartwright was believed by some to have been the first


settler of the town of Madison, but that is actually not the case – in that he was neither "first", nor did he live in the town, but only near it, within a couple of miles. He apparently moved to the extreme western edge of Madison County in his later years, living on land that was bounded on the west by the county line, near where Madison was founded in 1856.

The debt of Henry W. Hall to the estate is interesting, because John Timmons' friend and the first guardian of his son (William), Dr. John Hardie, had married Mary Hall in 1828, per Madison County Marriage Book 3, page 582. Of course, Dr. Hardie also married Harriet M. Saxon per MB 4A, page 29, in 1844, and it is not known what happened to Mary Hall Hardie.

		39			100	23
a dist of notes wie	of acc	even	0 6	eling	*** 5	
to the Estate of Ins Pinnas	Der	6	in file	· wi	æ	
The accompaying appearance	wit	as J.	last o	f the	-	
Inventory of the Effects of sur	1 Est.	ia				-
Morne of Potter Ham of Swanty	VALE	Jean	When			
apolar of Cartweight			May	1844	The state of	
. Soul Metalolin			1	A COLUMN	-	
· Foult Comen			1.			
. Sac 10 76.10			(5)	100 100	100	01
. P & author	1	1	K -	1808	A CONTRACTOR	00
. It Erete			/ "	1835	1000	50
" Poyton Spance	135	- 3		1836		20
- Henry Munis	144		1			
- The facts	1	5	24	1840	2	50
· Mr bucch			1.	1540		
and & Bruth 10		17.3	1 11	7846	67	37
- Dr. Abrolugh Fruch	ting	-	Simon	ap.	23	57
Mal I Calhoun O		21	tope	1846	250	000
* * *	1	A		18.47	250	100
to the late of the late of the		3/3	4	1848	2521	re
				1849	2500	00
* *	1	A		1850	2500	100
* *			-		2500	ida
a a		Ax	1	1852	2520	00
And If Millimen & Rebothwar Goodbellemen	man.	1845	4 Mant	1846	1080	100
14 W Mathews 1 1 9 Wallenter	Velyan	18-15	100	1845	140	1 west
New to Welkenson On is & Harking to N. Olichon	a.Vi Vipi	1845	7.00	1848	3000	or-
1 William & Ty & Whilliam W. W. Black	- de	7345	. crait	15.46	257	00
Nest Smith o & Gir on Prime & Labor of first	Mucht	1841	15 Tept	1841	300	00
FA Had South a Nagh South & I Warden	7 /4/2	1845	5 fals	1545	20	
IN James Me & Dlack ward of it Pierme	Valing	1595	1 Feb	1546	48	
Cho Moders 1 4	45 ming	1845	" In July	1546	150	T-1,6
Ino dimpen o			Marie		300	
In Harris of Cal parting the 18			much		1800	200000
The Hardie wise from I mach 1841	11	1840	1.	1844	1700	-
	1	-	1 3			The second

Arrest frought ferward Mone of down Morning Security Comunits When Sine When dur Monniel Sac Dicken O X and for 350 7859 28 any 1838 7 apr 1841 1214 2212 W- Vanfatt. 1 Trumer dais to assurance the Uly 1839 22/19 1839 400 00 on 1 15 the 20 any 1811 Stay 1834 6 .. 1839 br 00 Same I wet from tim advances HI WALL Ja Hd Amithout 1 Lan 1846 11 35 OG State from for 1750 dellaw to make title to 1800 were land in Jeyas in the county of arberton 175000 be share of thet in Modern lumpide Canteny and 258 polar A16.00 Consular of A. Bette of who has Immonsoles The State of Alaboma 3 Sefore no A fine M. Oley black. the die on boundy II. Sof the hours of bount of sold bounty This day personally appeared Thouston To Les Execute of the last Mile and Lestament of John Timmen deceased and made rath that the above and foregoing is a time Sween Tong of the totes Bonds money 96 belonging to the Estate of This Jestator which hascome into his hours It It In Swow to I Subscribed hefore me this It days of april 1816 Ohn Mr Oley, lolk bil Make of Cheatenna Ochham Court Manie 18th 1846 Con United of Acht to belonging to the Estate of do lin Summer de Dearer having ben returned by By The Sen Em enter of a Cornel to in Contes Summate Sh Mes Sage 198) Summent to Jan Carte Vand Smealing new roly hearded on the 31st of Openty in Sa Record BR 2012 Sugardo 4300

The Timmons estate (when managed by Houston H. Lea) also paid off the accounts owed by John Timmons, either from before his death or for the upkeep of his son and plantation after the death of John:



```
ensed & Sayler 164 25
                                  60 132 00
                                      1000
1847 mar 26.46 + .
                                      91.67
1866 De 20 49 4
184 chor 16 869.
                                      12.69
                                      200
   041552+
                                      150,00
                                     850,00
                                     85610
 any 1. 50 +
                                     20100 185 -
     20 50+0
                     Frist y Nortin
                                      900 662
                       Defetund)
                                             18 65
                      J Blund
                                            3667
                                            11 14
                     ann I hones .
                                            98 95
                                           13 55
                                      1640 1194
                      6 Mackento
                                             985
                                            1005
                                             5 95
                                             212
                                      1 627608
                                      395 240
                                     217 19 157 18
                                       275 183
                   Somuel & lang
                   Breuten Valary
                       Los 148219
```

```
25 00 19.55
                                      08444 45 31
                                      348,26 184 29
                                       14415 7591
                                             14 10
                                               762
     120,40
                                       27 83 1794
18 kg mar 6 12690
                                       8626 18 28
                          (Rogers (Jan) 208.05 10860
                                       85000 436 32
 Nor1, 129+
149 and 130 x
                                             51 38
                     Crarter Villett
                                             702
                                       100 00 5142
1886 66128 - +.
                                              5 00
Mar 13 . + "
                                        60 34
- may 20 - +
 18511
                                       250 124
  any 13/3/+,
                                       1631 806
      - 132xa
                                       6000 28 10
  Vac 20 100+-
    In 101 +
                                       30 16 14 10
                                       18:37 385
                     Vouman & Hor
     12,13614
                                       417-6204 62
                                       3/334 14289
      19 137 40
      301884
                                       2850 1292
 Just 26/39+.
                                       38.96 12 97
 Stept 1. 120+0
                                       1900 848
    27.141+
                       Q D Dardny
 Oct 117/40x.
                     Secret Cost
                                       19.80 5 45
  Vor 38 14340
                                       72.60 31 04
     30 1464
                                      500 00213 55
                                         7.00 298
   by 26/1/1+
                                      6251231855
                                       500 00 213 30
                                       4050 1873
                                       Fot. 72 3676
                    d. by . Thomason
                     Quanter Dalay 85000 36832
                                     $15,424.171717.14.04
```

	3
N 1 1 2	Landy of
1853 Touch I mont brought forward	918.424.17 17484 14
July Joseph Carpin Sne W. Cleg	3170 8468
July Janes Careful of No homasami	13/00 628
Jones Jours Ocal Pearson	1.25 51
Je 16 1 - al Con Rouge	16:00 675
John	2162 1414
15 to 155 to 10 10 10 10 10 10 10 10 10 10 10 10 10	101.64 4927
10/10	130 709
Min . July of Grad	11.16 416
HO IT HOAR!	786 320
1664 J. J. J. J. 26 246	15 10 34 69
mark 7 160 m - 2 2 destert	138 50
In its. Chenry Collin	7.50 1116
Of the + year	76 00 2 39
may Illan Mainer Demperer	110 1846
1 19 169 + It a Munt	3 44
	370 22 143 59
1 1 1 1 1 1 1 1 1 1 1 1 1 1 1 1 1 1 1	1324331561
The state of the s	2 26 21 07
The July to Same Caraba	1400 527
ad 251/64 . Medin Pre	326.71 123.91
Spirate 1764 - Jame Co Osm	11/12 394
	211.32 8574
Hot Jan 1 11 + 1 1 1 1 1 1 1 1 1 1 1 1 1 1 1 1	1077 537
with most of a second	04 30 2131
Part 20178 + Jame Parin	13 60 479
West of the Genetor Dala	
Jely 0 181 + Set Lely	66 86 24 95
Petr 6.184 I Dealette	186 36 76 98
Pot 2 1884 91 158 Dicions	400 138
Cis 10182 Charle Cross	600 207
18to	7 10-11
Sam 10118 to Jim Mit Synch	400 00 135 11
1 Jellet - Makelall	10/1/2
A TO THE PARTY OF	26
IPC .	13 00 60 83
1 19th In Small	1200 407
3-6 1.191.1 J.16 Xword	011 20 39 06
Water II	122709. \$ 7.19096 51
Desiration of the second	
	1270.74

```
1000 333
                                                3 33
                                          900 3019
                                          5 00 37 82
                                           1 36 15856
                                        514.00-199 29
                                         15610 232 32
                                         16300 6509
                                        29 69 101 21
                                        200. 64
                             bluciones
                                          15 50 496
                                          J.70 184
                                         St. 00 1800
                                                 35 10
                                          30 00 10 22
                                         10159 100 52
      -211+-
                                      weed for 50 1260
      19312+
                                        723 18 202 49
  am 1.216 40
                                         163 68 42 55
  1 -2164
                                          1950 669
11.86 CHill. 250 4.
1888 CH 4
                             by A Pentagete
           And at endet of Estates with Branky Willen $ 523 85 2216 20
       1 215 + " Pais 1.13 booms
                                           116 71
         174 -1 ..
                                                 30 43
```

The "Samuel C. Grubb" who was listed on the first page of the accounts paid by the estate was shown in the 1850 Madison County census as a carpenter. The census records show only one such surnamed person in the county during the time, even though there were several more Grubbs barely into Limestone County, near the town of Madison. In fact, the 1850 census record (shown below) for Samuel Grubb has a nearby household headed by Thomas J. Clay, who was one of the first merchants in the new town of Madison in the later years of the 1850s.

The bill owed to Samuel Grubb by the John Timmons estate would have been appropriate to cover extensive carpentry work, such as for building a large barn or a house or something of that order. Unfortunately, the estate records do not show the reason for the debt. Still, it is interesting to speculate about the possible interrelationships between the early residents of the arsenal areas and those pioneers who settled in the nearby area that became the town of Madison.

al.e	farma enumerated by	me, c	m the	day of	1020	1850.	may	Ant Hardel	:
	The Name of every Power whose most plans of state in the that day of John, 1988, was in this family.			Production, Goodpoline, or Trade of made Male Primes over 10 june of spin	-	Plant or Born. Naming the time, Tending, or Country.		===	
-	91 (14) × 1 + 1			1			10 11 11	10	
				y		alataona	TT		1
-	Snigh Eller	25	77.7	Taimer	-	Rielama			1
	Martha	19			1	Matama	111		1
	Eliqu	7				Malana	IV		1
	Irhn	16		Muchant		Vertineas .	17		1
e 230	Thomas & blay	31	1000	Muschant		detama			10
-	Yarah /	26				alatama			
-	Henry	5		Muchant		Turana'		1	1
15 - 10	Selai W blay V	24	12120	Yatter-	4.	1.			-
1231	alen' 6 Hamillon	1	M.	Jaren-	60	Youndter!			1
	theyateth	1	7						
-	Hannah	-	7			dalama			i
-	William	1000	tu			Matama			
-	Mayard Lacy	58	17 - 1		-	A. Carehua		1	-
7 732	Samuel Grut		Dec _	Carpenter		You maken			
	Yarah	35	×			Jonnelse.	7 1 1	-	-
	Madrson		In	Carpenter		Tennifee	-		
1	Eliga		×			alatama	-		-
	Lucy ann	16	x			dalana		-	-
	Elizabeth V	14	7			Malana	1 1	1	-
U 233.	Devoit 6 Henkate	21	de	Yainer	4000	The state of the s		-	-
	Y & Hinhate	22	14	Brechant		Matama		-	-
	Walles Henhate	33	Ne	mene		alabama	111		4
	Mary ann	20	x			Matama			4
	Yatah	28	ne	Mone		alatama			
1 230	annew Hinkade	10	T an	Decter-		Janualle			
1	Eligabeth	100	7			Matana			
	martha ann	13	12			Matama			
	Mary Lane	11	17			alatama	11		-
	Sauly		×			alabama			
	Themas	0.1	m			alalama			
	Jemy	17	du		1.0	alata ma			
55733	1	5000	2.4		3000	Vujema	1		
200	Mary		7			Lugar	1		
	A malank			Mudeal	1	alalama			
16 75	6 Seseph & Inffin	3	2 200	Yaimet	1	Malana			
9 23	Milly	3	37	1,000		alatama	-		
		_	17	No. 1		aletama	1 9		
	Hijah		On			Matama			
-	Mhu		¥	The second		alabama			
	Lusas	_	27			Hentucky		X	
	Mujah Buglas			Prich main		Malama			
173	Polly		37	Prince man	X	Zouneker	from the		

The assets of the personal ("perishable") property, including slaves previously listed, of the John Timmons estate that William Hardie Timmons inherited from his father are given in the inventory below:

The same of the sa	Probate Record Ba	K19
12	Page 272	
1000	we then sal the mant to day	for Willy cer co
on the	Little of november 1844	
1		for Willy cert co
Mornisment	of the for whater frontesty lelong	for Willy all co
Docen	red.	
an app	airement of John Jimmons of	refully by Samt Nathon Same the
mal	covis o The covers on with nor 11.	cooping by Same Hattery James Ha
No. of Contract	17. 17.	
	I thild Inc	600.0
dest		***
28:00		150.
Buch		· · · · · · · · · · · · · · · · · · ·
School		251.
Blancol		610
Valham		Free
All decision	14 ·	See a
Louise	06 0	· · ·
Ening		2000
malilda	3	1000
al		400
im		2 000
aloney		100
Louinda		
Andres	16.	
· Grase	14.	in a
2 line	/3 4	400
Commissione	"	400
Holla	9.	1000
8,11	or y .	3677
niling	1.	
Haddy		2000
Priscilla		200
Charity		1400
many		
Venge	17.	
moure	21 -	6000
26 enry	77 -	in
dim .	di.	dere
Diek	** .	200
Julia	41 .	inn
2 den	7.	inn
Short	uh.	oven
Charles	10.	ran
mat		sma.
Him		1250
Sac	47.	
A STATE OF THE PARTY OF THE PAR		tord
S. M.S. C.	amou	and Enraise forward fit yyer
Humps	brey or years amon	nt Grand formard & the yyear
Frank	,	better
Indy	STORY AND STORY	Inn

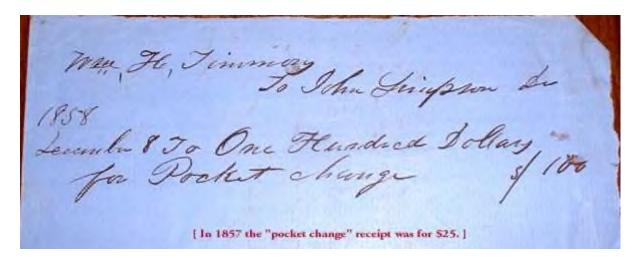
```
273
                                              Page 273
                                                                  440.00
                                                                  550.00
  major
  Peter
19 Viron storge
                                                                   275.00
                                                                      100
5. 18 ruding Some
                                                                     20 00
8 Amos things
                         4.00
40 Sheats
of Smale Sheats
                                                                     1900
ys cold they strovels in
                         200 1004
                                                                    45000
1 des on Wagn
· Maggow tongaw Kelamer
                                                                      000
Whent Jam
Cotton Vin
                                                                     1200
1 27 hippor
2 Theret & Spade
2 och maggen Wheel
. In Mulyands
1 mules
& Dille
1 mares
                                                                     140.00
1 Hearing horse
                                                                     04.00
9 milch come & calver
                            5.00
                                                                     45.00
1 World Sture
                           10.00
                                                                      8000
11 Dry 6ms
                            10,00
the Ventings
                                                                     4500
, May coer
I dem Henger
                             34/2
                                    amount Garried found $ 21 41251
                                   Amount Grought forward
1 Arm
18th Gen
                                                                      1500
sy Weeking Hoer
                                                                      0 160
12 Chopping and
                    100
                                                                      1200
" Gentling Heres
16 Single Just
                                                                       500
16 Side Harres
                                                                      2100
 16 Marse flough
                    125
                                                                      18 40
18 cay Dills
                     .~
                                                                      16 00
14 But Dong wo
                    21
 15 Clifines
                     25
                                                                      045
 15 derugles
```

```
MAD. Co. AL
Probate Record Book 13
15 Bridles
                             Page 274
                                                                0.70
 2 de of Cut James 600
                                                              12.00
 , double two or single do
 , Lot Exquetore
to for Stretches
1 Cores Har
140 Barrels From
1 Oleanur Enringer
21 Stracks fraction
                      5.00
 6 Grilow Ofuners
6 Greting
                      57
6 Frem Vores
1 Bulling 1800
1 de Haggen
, de ditte
& Log chains
2 West hider
                     100
& Fram Softher
4 13w Kives
1 mani Saddle
1 Seds House
, China Spress
, Duran
, decretary
1 det dining vates
1 Deefing call soluto
motal buck
 Let Freeling How
                                                                15 25
 . China Ditte
                                                                 000
, Wrillman Soffe 34
1 det Stafe Man
" Enstand
                                  amount Carried Goward fra 824 40
                                  amount Ground for 126 40
, Doy delver chill spoms + 1 day our spoons dugne days
+ 2 Salt Spens
day diving strives thought
                                                                 **
                                                                 600
, Lot Goffe sois
1 Mailes
 , Coffu mue
                                                                 200
1 Work dland
                                                                 000
1 Looking Gladd
                                                                  10
 Candle Stand
                                                                1,35
8 White H Check Commercial
 4 Pinntils
                                                                 100
 1 Hay Enfects
 5 Stone Saw
 2 Brillania Samps
                                                                 200
 , Del Can
 2 to amp Grader aich
```

```
MAD. Co. AL-
Probate Record Back 13
                                                                         475
                                    Page 275
                                                                          1.00
 2 Smuffer dray strong per
 , Gor Shovel I Sings
                                                                          225
 2 . Andiens
 1 Silver Watch
                                                                         1000
 1 Hed stead
                                                                          200
 , 18 ed Blend Heination
 1. Mot Bun
                                                                          000
 , Hefer diets
                                                                         10 00
 Marketand Bome shillher
                                                                          000
 , Hed Stead of winders
                                                                         4000
 1 2.
                                                                         8000
 1 Orlding Onla
                                                                          $ 00
 , Doundle Vell & Donatone
                                                                          1500
 1 Large Stilles
                                                                          400
                                                                          000
 1 Spinning Wheels
                                                                         18 00
 , Lot Grotting Wilmels
                                                                          10 00
 4 Eldar Fails
                                                                          100
          July
                                                                           100
          dange
 4 mill Pails
 2 Gricks
                                                                            01
 3 Choone
                                                                          200
 , Sulling Stand
                                                                          100
 1 Errot telanenge Stuffen
                                           Amount Council forward /24.19 1.40
                                           Amount Hornple General 24 190.40
 1 milk Strainer
 , Can + Huler
                                                                           100
 1 Frind delond
                                                                           100
  3 Outses
                                                                          20 00
 , augur
                                                                            20
 , Grand Break
                                                                            20
  1 Chains
  , Lot Broke
  + Onla Gerthe
  6 Cows / Calras
                                                                         8600
  1 Hothoun
                                                                         2000
  1 Steen
                       In which Luman 6.00
  y Em
                      has an Interest
                                                                         3500
  9 yearlings
                                                                         1100
                                                             Sam Hacen
                                                              M. S.Levis
State of Madama & Defore me dela Willy clark of the Coming Court of said County
 Maderon County B this day ther smally appeared Samuel Haken one of the appare
 appointed by the cophans court of said coming to Appraise the few hall of reparty to
 longing to the Bolate of stohn Summons downed and made outh that the foregoing
 approximent was made with this that Budgement and still
 Normale and Subscribed
                                                             Sam Wallow
 Lefone me this she nove 1845.
                                                             M Adenie
        In m. day aleco.
```


The Meriwether A. Lewis that attested to the perishable property inventory above was a distant cousin (but contemporary, both in time and place in Virginia) to the famed explorer of the Lewis & Clark Expedition. The local Meriwether Lewis lived just northwest of the town of Triana, having a plantation where the Boeing facility is now located, between the runways of the Huntsville – Madison County International Airport. His tombstone is located in the old Triana City Cemetery. Several of his descendants moved to the town of Madison and are buried in the Lewis family plot in the old section of the Madison City Cemetery.

As William Hardie Timmons grew, he obviously required some cash in hand to enjoy life. Below is one of the many receipts made to the estate administrators to account for William's "pocket change". As one can see, William was well covered with such funds, considering the value of money at the time.





The legal requirements for guardianship over William Hardie Timmons ended when he reached the age of 21, in 1860. The item below (which was previously shown) provides the receipt for posting legal notice in the August 29 issue of the local newspaper (The Huntsville Democrat) that the guardianship was going into a "final settlement".



The 1860 census showed that William was still living at that time on the Timmons land in a household headed by his maternal Aunt Margaret L. Finch ("Fynch"). The fact that the household was on the Timmons land is noted by the neighboring households including those of Nancy T. Graham (of the Dickson – Rankin Cemetery area) and of Nathaniel Evans, who witnessed several documents of the Timmons' transactions.

6	25.		Hugh mitchell	8	hu					"
1		"	Who !	2	new					
	115	116	Sancy Y. Salam	51	7.		Farmer	17.600	10,550	lingine
1			Juria "	20	4			-		da
1		,,	Virginia	15	3					
1	E. C.	"	Julia of	16	4	-		-	-	"
	116	117	Jathaniel Grand	11	m		Musico	-	15110	"
1	10		Jarah & "	29	*			-		
1		"	1111 h	1868	m		a		-	
		"	James H .	4	m		0.61		-	
8			Ichn	10	m			_	-	
,	1/7	118	Margaret & Tynch	45	7	1	mone		1500	
8		4	no Hyimmens	20	h-		- 11	-	-	dalahana
•	1/10	110	William Ballas	12	m		Milcher	4	-	Jenne
•	1000	1	darah "	10	2				_	0
1		1	James "	15	m		1921		-	Levegen
N		1	Catherenes	1	9			4		101
19		1	mand	1	1	-				Alalama

1860 Madison County, Alabama, census page 076: Nancy T. Graham, Margaret L. Fynch/Finch, Wm. H. Timmons (Madison Station P.O.)

By the time of the 1870 census in Madison County, William Timmons was heading his own household. He was listed in the "Green Grove Post Office" area with his wife "Anne" and son John, who was given as age 2. Their household was surrounded by those of former slaves who had taken the surnames of Timmons, Lynch, and Joiner. Note that Margaret L. Finch is not included in the household in 1870. However, she is listed in William's household in 1880, and she died in 1899, before the 1900 census was taken. It is not known where Margaret was living during the time of the 1870 census, but she may well have been visiting with her siblings who lived in Tennessee or Kentucky at that time.

190 Murchal	Le Aut	14	cap	L-SE A	-	***		fu				-		-	reen &	nce: _Z	Off	Post
Crosses man		7	i in	1	1		-	1		tes tenune	Teart or 2		-	Destro			1	ί.
	111	-	mand other ratio is	THE STATE OF	THE STATE	Salar of Savigo Sints.	and other law.		Place of Rich, sening as Testiney of E. S.; Country, II of Benigs	1	-	Probable, Occupation. - Trade of each present, and ar female.	IS THE REAL PROPERTY.	SELECT STREET	ony pres, visa on the feet day of war in the Souly.		1	
19 20	18	17	15 10	14	13	12	11		10	0	8	7	8	4 4	1		2	1
	. 14	J	7					3/1	ala			Perping House	1	60 2	chetin	Zimmer.	86	è
1								_	ala	400	2 4	Farmer	18	210	Secrismin	Lee		
		1			6		V.		ala	1	2	Farm Laborer			Hugh	-		
		V		1	3.		- 2		ala	(3	Kasen talner				-	- \	
		1	1		e.				ala			Farm Labor				Bell		
1		1	1		-				ala	120	-	Farmer			. Levi		87	9
		1	1						ala			Peeping House				-		
		1	1	-				4	ala		-	Farm Laborer				-		
	1 - 11	1	•					a	ale			Farm Laborer	1	162	Milded	-		
		1	1		4			a	ala	-		Farm Lone	18	30	. Harrist	hada	88	0
					ě.			a	ala				1	72	cherita	_		
			. 0		S.			a	ala			200		4 4	Scott	_		L
		Ц			-			a	ala					22	Mary	_		
		Ц			her			a	ale			2.7		12.00	Charle	_		
		1			(4	ala	1 .		Fann Fabre			Jadan	Ban		
	1	1	1		1			ra.	Leng			Farm Laborer			n Joseph	Harris		
1		4	1						ala	500	500	Farmer	Roll	480	Elisha	Joins	89	7
		1	1						ala			Luping House	18	35 6	Silvia	-	-1	_
		2	1					a	_ ala		,	Janu Laban	Coll	17 4	delin	7	-	
1		1	1		A			a_	ala	1500	500	Farmer		5000	Millian	Jane	90	2
		1	1		5.			a	ala		_	Ruping Homes			Jours	-		_
		Ц			13.			•	ala	1		Sept.	14	9 12	day	=	-	_
		Ш			41			a	ala			1000	24	12	Sarahl	-		_
1		1	1		3.		1	9	ala			Jam Labora	18	234	Tour	Lyncs	- 1	_
		X	1						ala			Fann Laborer	14	13	nou John	Time	_	
		X	/		1				ala		-	ham telas			alexande	-	_	
1		1	1	1	4			2	ala	1500	1205	Farmer		2900	m James	Zienn	91	3
140		1	1			Ш		a	ale	_		Paping House	18	25	Bucille	-		-
		1	1		0		1		ala	_		Carm Laborer	Roll	170	Solane	-	- 1	_
				1	1				ala	-		4500	4	5	Ellen	-		
		1		23	1			2	ala		45	510	44	300	Myall	_		_
		V		14	Sec.		10		ala			in the	14	2	amande	-		_
100	4		3		21		-	a	ala	-	7		M	TE.	Mayaret	-	Щ	_
3	3.45	1	1	6	1		1	land	Maryle	-	12.	Verping House	18	70	au Peles	Line	92	14
1000	Seems.		4	-	G.		1	a !	ala		-	223	18	12	Carelin	_		
1			84		0		1			2.000			17	300	The Million	French	93	5
		6	3	1	N		6.7	a	ale	1		Resping Home	77	30 %	anne	-		
Act.	1500	2	N	1			3		ale		12		17	24	John	-	13	
		,	1	1	8		08		al	75		mustec Loward			Louis	Lynch	94	26
		1	1	1	×	1	3		all			Farm Labora			Lilas	Typica	94	26

The 1880 census (provided earlier in this report) showed that Margaret Finch (incorrectly listed as a widow) had returned to William's household, along with a nephew of William's, Edwin, who could not have been a child of Margaret's. So far as has been found, Margaret never married or had any children of her own. The 1880 census data also revealed that William Timmons had taken in the black (former slave) widow Elvira Lynch and her children, who probably provided housekeeping and cooking services for their room and board in the household and on the land.

The 1900 census showed that William's household no longer included his aunt, Margaret L. Finch (who had recently died), nor his nephew Edwin, who appeared with them in the 1880 census. Likewise, none of the children of William and Annie were listed in the household. The census shows that Annie had given birth to 6 children, of whom only 1 was still living at the time of the census. (That one was Sophie / Sophia, who had married David C. Jordan in 1896. She was born in 1871 and still living in Guntersville in 1951, when she wrote letters to arsenal officials to demand maintenance of the family cemetery.) Son John H. Timmons had died in April of 1899, per his tombstone. (Information provided by descendants indicated that the family had problems with tuberculosis.) The William Timmons household in 1900 included John's widow, Elizabeth, listed as the daughter-in-law of William. Also listed were Elizabeth's children, properly shown as grandchildren of William.

12	CETTER	14	1	abode on June I, 1900, was in this family.	k - 3	1		DAY	TH.	6	11	1	i	1340	Date of the late	- Jarrary; if of Saniga Mirch,	give the churchy sulp.	i.	1
1	1	id	Thirty of	Bake company first, then the given was a sed middle brilled, if early. Textures compy person tiving on Jenn 1, 1998. Over elicities have done Jean 1, 1886.	Substituting of such person to the food of the liquity.	Color or man	1	H-mi.	1-	Age at two tortials	Whiteholder	Remains of passes in	Salan of how children, a	Renter of these of	Floors of birth of this Princes.	Flow of Sand of Ferniss	Place of block of Morages of this person.	Par of languages	
		1	•					,		•		fn	u	19	11	16	18	14	1
		344	34	Samuel Oh	Head	13	m	may	/879	26	710	2			Ulabama	'Virgina	alaborna		1
			,	- Ida 20	wy.	13		Jung					1	1	alaborne	Walanna	alabanca		
				- Thilly G.	Daughte	13		och	1899						alabame	alabam	Celaborna		
		34	147	Donk Heller A	Head	10	200	non	1867	00	74	4			Matama	alabama	Derman		
				- Bulle	unti	0	2	augt	1882	12	m	4	2	1	alabana	alabamer	alabama		
				- Phillip 0	Son	13	m	Such	1897	2	5				alabama	alabome	alabama	4	
		345	7.5	Our Kill	- stied	10	778	and	1537	60	770	32			alabum	Southand	Southendin		
		I		_ Uma E	unt	w	P	Que	1507	60	700	39	6	1	alabame	Dowtandi	Vergerow		
				_ Olyabet	Rintam	10	70	84	1871	29	200		3	3	alabana	alabama	aletone		
	11-11-11	1		Guyenel	fu.Son	40		There	1877	2	5				alabama	alabama	alutono		
19				Milliamile	fusa.	0	me	Que.	1873		5				alabans	alabarna	alabano		
1		V		- Inna R	And Nacyhl	70	2	Fely	1979	2	3				Walnu	alabarra	alebuma		
1	1	344	3.57	Marre alfred 3	Head	13	201	augh	1820	49	(On		1		alabama	alabuma	alabama		
	_	1		Mitale Ohour	Bounda	13	m	gung.	1170	27	5		'		alabama	alubuma	alebarra		
1		349	3.60	Had George 55	Head	13	711	mag	1874	25	204	10			alabama	alabama	alabumen		1
1	line at			Mennie	wife	10	7	gara.	1870	30	m	10	3	5	alabana	alsburne	alaborea		1
3		-		- Ohome	Som	13	24	mel	1872	8	5	Y			ulabana	Ulubarna	alabum		
3	_			- Anhie	Sine	13	m	140	1893	6	5			_	alabana	alabuma	Celaher		
3				John	San	17	222	mel	1477	3	5.				alabrum	alaboren	alabana		
	_	024	24	Goshu Baral 3	Thead	12	F	gum	1847	20	w		2	2	alatuna	alahame	alatume		-
				John	5-14	12	714	aust			- 6			_	alubuma.	alabama	Glabama		1
4.	_			- Hum	Son	13	m	Dec	1989	10	5				Makerya	alabane	alabama		

1900 Madison County, Alabama, Census page 112-B, Whitesburg Precinct, E. D. 107, Sheet 18-B

While William Timmons served in the Confederate Army as a Corporal of Company H of the 9th Tennessee Cavalry during the Civil War (see page excerpted from C. R. Wells' book, THE VALIANT SURVIVORS, as inserted below), he never received the intended Confederate Iron Cross on his grave. That can be deduced from the fact that no number was ever assigned for his cross, so it was never ordered and emplaced at his grave. However, the war years and the records that followed give some insight into William's character. Soon after the end of the war, William Timmons sold land to several former slaves. There is ample proof that some freed slaves eventually were able to purchase their own land from other landowners, but often the land was priced at a premium when sold to the black race, as opposed to sales to members of the white race. However, William sold land at market value to his black neighbors, negotiating the price per acre at basically the same as when he sold land to white purchasers.

THE VALIANT SURVIVORS -- The United Confederate Veterans of Madison County, by C. R. Wells (1998)

Pvt Lemuel W TAYLOR
Maj James Robinsons Co
Maple Hill Cem, Huntsville, AL
Marker # ? 357
7Nov1834=Sep1927,

Sgt. Newton P TAYLOR Co "E" 2nd AR Inf. Taylor-Martin Cemetery Marker # 357 2Dec1841=1912.

Pvt John P. THOMASON Co "A" 21st LA Inf. Stateline Cem. Hazel Green Marker #237 357 6Jan1846=24Mar1920,

Pvt John W. THOMPSON Co "E" 7th BN AL Inf. Maple Hill Cem, Huntsville, AL Marker #? 357 28Jul 1833.

Pvt Reuben TIDWELL Co "D" 1st AL Inf. Miller Cem. New Market Marker # 14Apr1837=26Jan1917.

Pvt. Calvin J. TIPTON
Co "K" 4th AL Cav.
Shiloh Cemetery, Ryland, AL
Marker #
5Jan1850=30Oct1918,

Col. David H. TODD 21st BN. AL Artillery Maple Hill Cern, Huntsville, AL Marker #199 B. D.

Pvt. Havis TONEY
Co "D" 1st LA Cav.
Toney Family Cemetery
Marker #502 357
B D5Oct1923,

Pvt. R. D. TRIBBLE 4th AL Inf. Old Madison Cemetery Marker # 7Nov1841=4Mar1914. Sgt J W TAYLOR Co "i" 4th AL Inf. Hayden Cem. Hew Hope Marker # 20Apr1842=26Aug1902.

Pvt. G. L. TERRY Co "F" 3rd AL Inf. Maple Hill Cem, Huntsville, AL Marker #160 B. D.

Pvt_James T_THOMPSON Co "A" Forrests' Cav Shiloh Cemetery, Ryland, AL Marker # 3Aug1828=28Dec1896,

Pvt Samuel THOMPSON Co "A" 36th AL Inf. Thompson Family Cemetery Marker # 15Apr1830=8Jan1866.

Pvt. David A TIMBERLAKE Co "F" 4th AL Inf. Maple Hill Cem, Huntsville,AL Marker # 361 21Jun1833=20Aug1917,

Pvt. Jonathon H. TIPTON Co "F" 35th AL Inf. Ragsdale Family Cemetery Marker # 19Nov1842=

Pvt. William P. TOMLINSON Co "E" 3rd Conf. Inf. Browning Family Cemetery Marker # 30Sep1840=23Sep1908,

Pvt. John M. TONEY Co "B" 9th GA Arty. Triana Cemetery Marker # 357 B D.

Pvt. Thomas H. TRIPP Co "B" 44th TN Inf. Madison City Cemetery Marker # 8May1841=12Aug1914 Sgt John W TAYLOR Co "I" 4th AL Cay Hayden Cem Hew Hope Marker # 29Sep1826=26Nov1884

Pvt. Charles THOMAS Co "D" 30th AL Inf. Thomas Family Cemetery Marker # 16Apr1815=30Sep1871

Pvt. John A THOMPSON
Co "F" Forrest's Regt
Maple Hill Cem, Huntsville AL
Marker #404
B D16Jun1930

Pvt William W. THOMPSON Capt Douglass' Scouts Thompson Family Cemetery Marker # 357 17Apr1835=1910.

Cpt. William H. TIMMONS Co "H" 9th TN Cav. Timmons Family Cemetery Marker # 22Aug1839=16Jan1908.

Sgt Andrew J. TIPTON Co "C" 50th AL Inf. Gurley City Cemetery Marker # 357 1833=1907,

Capt Hugh L TONEY Co "D" 36th VA Inf. Madison Cross Roads Cem Marker # 15Sep1837=9Jan1908.

Pvt. E. J. TRAVIS Co "G" 2nd TN Cav Ready Family Cemetery Marker # 1850=1940,

2nd Lt Yancy P. TROTMAN Co "E" 35th AL Inf. Farley-Crutcher Cemetery Marker # 1821=1891, Madison County Deed Book KK, pages 627 - 628, records the sale in 1869 by William Timmons of land to William Joiner, Elisha Joiner, and James Timmons -- all of whom were former slaves who had probably worked the same 55 acres that he sold to them for \$637.98 (\$11.60 per acre).

MAD. Co. AL Deed Book KK Pages 627-8 William H Timmons & wife 3 This Indenture made and en-Miam Ho Simmions, and Anna Simmons The County of madison and state of Alabama, and William Joiner, Elisha Joiner, James diminous of the County and State aforesaid, of the Wilnepeth, That whereas the parties of the for and in consideration of the sum of six hundrid & thirty Seven 98/100 Dollars to Their in hand paid, The receipt of which is hereby acknowledged, have this day bargained and Sold, and by thise presents, dath, bargain, Sell, enfeoff and Convey unto The aforesaid William Joiner wisha Jainer and James Simmons, Their heirs and assigns forever, all that certain tract or parcel of Land, known and designated as follows; The fractional part of the North The North west Quarter of Section No 22, in Foundain mo. 5. of Range No, 1. west of The Basis Meredian, and, deveribed as follows (viz) Beginning at a Stake Sixteen (16) chins

628 west from the worth bast corner of the South & ast Quarter of Section no. 21, Iwenty one, East of and near a Past our Tree, runing thence Fast along the Quarter section line Jen (10) Chains to a State, Thence North bight (chainst a Stake There North 3950 west Three 4 755 (395 chains to a Stake in The Friana & Whitesburg hoad, thenew North thirty Light & 3/4 " 38 3/4 + East Thirty Six & 19/10 (36 1/100) Chains along the center of Said Friana & Whitesburg Road, Thence west with Section line, Swenty dix (26) Chains to a stake, Thenew South Twenty Three (23D west, Nine Chains (9), Thence South Four tune (11°) & ast, bight , 50/100 (8 %) Chains to a Stake nears North of a fond, Thence south Junty dix + 1/4 (26 1/4) East four + 50/100 (450/ww) chains to a Stake in The Friance & Whilisburghon Theree South Swenty Nine + 1 (29 1) west, Nine + 12 Chains lite place of beginning, and containing in all difty five 84 in (55 acres more or kel, and detecated in vowership & Lange aforedaid, of the country of madison in the Malale aforessid, To have mating to the Said William toiner, tiesha toiner and farmes Thumon ₹X∞ 7X all (coloured) Their heirs and assigns forever, together with a The rights, privileges appurtenances There emito belonging orin Book 627 any wise apportaining, and the said first parties forthemsels their heir's executors, administrators and assigns, dehund and by three presents, will correr serrant and define the daix tille from Themselves their horn, and brom all and in person or persons wholsoever; In tolimony whereof the dais first parties have hereundedet dier hands, and affined Their Seals, The deals being der des. The day day and year above written. 1. 76. Jimmon Sis Ligared Lealed and delivered Annie & Timmon Ste in the presence of an seling of The Peace in and for madwen County, Ala, Just, Of D' Welson, Joh - (Stamped 19) State of Alabaman & Robert D Wilson, a Justice of the madison County 3, Frace for Said County, do hereby con by that William Ho Vinnenous and his wife Americ & line mons, whose name are digned to the foregoing and who are known to me, acknowledged before me, out day that being informed of the contents of the conveyance They executed the Same Waluntarily on the day the Same bears date, Given under my hand the she of day of for C.D. Mison, J.B.

Deed Book TT, pages 19 - 20, shows the sale of land by William Timmons to Peter Timmons, another former slave of the family. This sale likewise occurred in 1869, with the land priced at \$900 for 100 acres (\$9 per acre).

June 1872,

MAD. Co. AL wis Me Douglass

Deed Book TT

Roges 19-20 (1869)

June W Timmon twife 3 This Sudenture made this 1st day of

To Deed 346, in the year one Thousand Eight

Peter Timmons 3 hundred, and 69 between William Ho

3 Timmons and Annie & Timmons his

wife of the County of madison in the Itale of Alabames of the one part and Leter Vim move of the other part, Wilmputh That the baid perties of the first part, for and in consideration of the Sum of (\$ 90000) sollars to them in hand paid, the recipt who of is hirrby as knowledged, has this day given granted barquin Told, conveyed and confirmed, and by these presents do give, que set bargain Sell, conory and confirm unto the daid party of the second part, all that certain track of land, lying and being the boundy of madison & State of Alabama, known and descrit follows , viz; Beginning at the north bast corner of Section 21 Showship pive Lange, one west, thence worth on destionline Horty chains and liverty five links, thence west on quarter Section line Forty thains to the centre of Lection Sistem, thence South on quarter Section line fifteen chains to a Stake thence East parallel with section line twenty four chains to a Stake thence South parallel with section line leverly five Chains to the northern boundary of Said Section 21, thence wast on Section line, Sixtuen Chains to the place of begin ming Soulaining one hundred sons more or lep; is have and to hold the above described track of land, with the time sevents and appurlingues, there and belonging or in any in appendancing unde the said party of the Second part his him and assigns forever, And the said parties of the first part for Thinselves, heirs, executors and administrators, de A 77 kereby, and in consideration of the premises, warrant and will forever defend the little to the above described and hereby granted premises unto the said party of the Second parts, heirs and assigns, from and against themselves, and all and every person or persons, claiming or holding under them, the said parties of the first part, and also against the lawful little, claim or demond, of all and cory person or persons whomsoever; In Jestimony whom the Said parties of the first part hereunto Subsaribe their name and affir their Seal, the day and year first above written. Win 16 Vinners Co digned Lealed and delivered in the presence of Annie & Temmons Keal ment Rison (Stamped 150) The State of Alabama 3 of Robert Ir digg a fortier of the dess meadion boundy 38 3 in and for Said bounty and Stole here certify, that it it demuell a sudscribing witness to the fory conveyance, known to me, appeared before me this day and Soon Stated that William & Timmon and wife Amieber mons . The grantors in the conveyance walandarily exceeded the same in his presence and in the presence of the others

William Timmons also set up a "land trust" for his wife in 1869, as a protected repayment for \$3000 that he had taken from her in 1861, when the Civil War began. That money was probably used to help finance his part in the war, and possibly to provide finances to the overall Confederate cause.

to the Which had been the think of which the state of the Corners of 10, hounds our, Thurs doubt about deallow live and now How chaves, Them but hothe both but Wish mere chains, thener fronthe hounds show degreen West, fourth chains, alean north fourthern days Choin to a Moke Thouse here to tracky dix 2 th start Aprile and with mine the weep the say i but decken line, Sundaing theme houth toundy shows South bash Quarter by hearty and, outhe mater Section chain with fresh hearth bare while by hills and bound, as fallend beginning at allete A source thinks forum and hours described demand heart of dard morder, abold he dard demande To declien the all at NE, of declien In confet the fine the brushe so dare dender the solle him he sollen the starte which well course unds the Said outly a the desent put Suchered part, dall turnly wrest bergen and dallalle County out diete, holy the that she love party of Land And a bear mans, of the decourt west, all of his The west part, and William Meden, in trucke with for so and belown the day william of mounts Madminist grade but which into this of day of him Son Martin in while the boll the the Sist distance of the distance of the house of the 290 Mart to nearly the very one I what talent - destillates of the star where she was the man I com and reducing to the house of th when the dark William to your near, it higher day Luk collect at dark thind chicarded a dies white and decimen to luderneedy bestock will be that the The whomas the daire William & Mountains believed appropriated, and were the Some yet to more he hall me tot, Me de warde bede of the orde Some o, and nell Charles the will be some William Wednesdand from the wing bearing herewell the million Hallmound September of the ma Maderin Councy the state of the month of A Sender Spiest go per he was not and hour was been took that to part 22 and the heart County aldanne, per begin believe in

MAD. Co. AL Deed Book LL Pages 6-8 (1869)

MAD. Co. AL Deed Book LL Roses 6-8 (189)

It is noteworthy that William Timmons "made right" his debt owed to his wife for the war as soon after its end as he was able. When he set up this arrangement with William Weeden as Trustee, William Timmons was still young, being only 30 years old. He actually lived until 1906, so this action was not taken in anticipation of an impending demise. It apparently was simply what it purported to be – a way for William to assure that his wife and children were covered adequately for future needs, no matter what happened to him. William Hardie Timmons made no last will and testament before he died, per the record filed below with the Madison County Probate Court.

TO THE HONORABLE W. T. Lawler.

JUDGE OF PROBATE FOR MADISON COUNTY, ALABAMA: Your petitioner, David C. Jordan, an inhabitant of this State, over twenty-one years of age, respectfully represents that William H. Timmons departed this life intestate, on or about the 16th, day of January 1906, leaving property in this State, to the best of petitioners knowledge, information and belief, of about the value of Twinty fine franklishing dollars, and not probably more; that said William H. Timmons was an inhabitant of this County at the time of his death. That your petitioner is the son-in-law of deceased; that the heirs and distributees of the estate of said decedent, as your petitioner is advised and believes, are as follows: Sofie Jordan, a daughter of deceased, 33 years of age and residing with her husband Dr. D. C. Jordan, in Guntersville, Ala. Lizzie Timmons, a daughter-in-law of deceased, 35 years of age, wife of John Timmons, now deceased, rediding at Farly Cla Eugene Timmons, a grand-son of deceased, 12 years of age, now residing with his mother Lizzie Tipmons at Farly, Cla, Hardie Timmons, a grand-son of deceased, 10 years of age, now residing with his mother Lizzie Timmons at Farley Ula, Irma Timmons, a grand-daughter of deceased, 8 years of age, now residing with her mother Lizzie Timmons at Farly Cla WHEREFORE, your petitioner prays that letters of administration upon the estate be granted him according to law, upon his giving the requisite bond and security.

D. G. Jordan.
Petitioner.

Legaronos.

Sworn to and subscribed before me this 28 day of March 1906.

Wy Lawler

Judge of Probate

111

The Farley community, where the widow of John H. Timmons (Lizzie) lived with her children, was located on Green Cove Road, on the east side of Highway 231 just north of Ditto Landing and Hobbs Island. The community took its name from Dr. John Benton Farley, who was from the town of Madison before he opened his medical practice in his house near the banks of Aldrich Creek in the community that became Farley. Dr. Farley was murdered there, according to newspaper accounts, and he is buried in the Farley – Crutcher family cemetery in the town of Madison.

At the time of the petition to the probate court regarding the death of William Hardie Timmons, Sophie Timmons Jordan was the only surviving child of William and Annie Timmons. She lived with her husband Dr. David C. Jordan in nearby Guntersville, in Marshall County. In fact, Sophie continued to visit the Timmons family cemetery and assure that the Army offices managed the grounds properly until at least 1953 or 1954. In one letter, she stated that she visited the cemetery every 6 months. On several occasions she wrote letters requesting that trees be cut from the cemetery or that access steps be prepared or the walls rebuilt. The 1951 letter shown below includes a request for help with emplacement of a concrete slab over the grave of her brother, John H. Timmons, who was the husband of Lizzie and father of the children named above as living in Farley, Alabama.

untersville - ala Oct - 3rd 1967

Col, Carroll A Hudson arteral Commander

Since having a conversation with Capt Brenneman 2 who ago, after a visit to the Limmon Cometery about moving the grave of my brother to The incide of the brick enclosure, have decided to have The grave covered with a concrete Blak." for safer keeping for years to come! May I ask if Capt. Bremmerman Post Engineer could have home concrete worker to make this Slab also fut it on the grows using coment around the grant for support of the stab. me a propt reply about the cost as I will pay for the work am nanting Uso let me know the dale to put it on the grave, for I want to be there on That date,

mis. Sophie Timmons Jordan or address- Mrs. De Jordan 298 Hill St. Guntersville - ala The family group sheets below, filed with the Huntsville – Madison County Public Library's Heritage Room by Margaret Lowe of Florence AL in 1983, show that Lizzie **Latham** Timmons remarried to William Robertson Beadle in 1910. William R. Beadle is given as the 4th child of Thomas Beadle and Annie Eliza Brewer.

				AL Public Library's Heritage Buom		BEDELY
	FAMILY GROUP No	At reference	Husband's F		BEADLE	(BEDLE)
	Tais Information Obtained From: 1830, 1840, 1850, 1860,	State of a	Day Month Year	Con, Town or Place Courts or Province, atc.	Sec or Country	ARE MAN OF S
	census Madison Co.Al:					
	Will of Abraham	Mar.				
	Beadle, Nadison Co. Al	1				
- 4	Will Bk. 1.pg. 182;	Burish				
- 3	Will of Elizabath	-	of Realdence			
- 1	Beadle Madison Co., Al	Occupe	tion	Church Affiliation	Military Rec.	_
1	Mill Bk. 1.pg.197:	Make ange	er. I arm Non (1) CO and			
out ?	Madison Co.Al. Probate	His Fa	her.	Mother's Maldes Na	me	
	Minute Bk.11.pg. 313:		Villate Best 1	daddan Name		
掘	Edmund Besüle, decd;	Deta Deta	Day Most Tear	Maiden Name Control France, etc.		-
	Var of 1812 Military	THE RESERVE TO SERVE	ra) miss its	Control or Company or Company or Company	State or Cleanery	ANC bits se
	ervice Record for	Birth				
1000	John & Edmund Beadle;	Death				_
題	-	Burial				
153	CompileMargaret T. Love	Places	of Residence			
ill?	Address 421 N. Locust		tion if other than	Housewife Church Affili	latter -	
1:56	Cmy, Safflorance, Al.		THE PARTY OF STREET		3.760	
	Date Aug. 1983	Her Fa		Mother's Matten Na	ine	
544	Children's Numes to Pull	ALViron a	Day Mosts Year	City, Your or Place County or Previous, wa-	Sale or Courts	ARL MILE
-	(Attracted in order of territo	Birth	ca 1774.	No 1812 War record. Va		
	1	-	on 2(14)	THE LOAD HAS I SCOTE, IN		
	Full Name of Spream*	Mar. Death	on TREA-A	o. Madison Ce., Al.		
m	Thomas Beadle	Burial	Ca 1030-0	, massaur vor, mar		
-	2	Birth		(served War of 1812, H	alifer Co	.Va.
		Mar.		(living Halifax Co.,	Va. 1858)	100
	Full Statut of Special*	Death		1-11-0		
m	John Beadle	Burial				
	3 (1)	Birth	1777		Va.	
	Letitia	Mar.		She left Abr h m. olv	orce gran	ted
	Full Name of Species*	Death	25Jan. 185	6, Madison Co., Al.		
m.	Abraham Beadle	Burial	******		Va.	-
	4 (2)	Birth	1777	W 91- 2 1.30 World		
	Full Name of Spoots	Mer.	Jan. 1026	M. Br. 3.pg. 418, Madison	1 00., 11	-
		Death	25Jan.185	8, Madison Co., Al.		-
m	Abraham Bendle	Burial	3.000		Va.	
		Birth	1777	9.M.Bk.4A.pg.321, Mad		Al.
	Nancy Graham	Mar. Death	25700 385	Madison Co., Al.		
Terr	Abraham Beadle	Burial	250an, 105			
In	6	Birth	1779-1781	(no 1812 War record V	a.) Va.	
		Mar-				
	Full Status of Species*	Death	ca 1860-6	, Madison Co., Al.		-
170	Josl Beadle	Hurial			15 1 15	-
	77	Birth	ca1775-17	83 (no 1812 war record	Va.) Va	-
	-	Mar.	ca 1803	(living "ilson Co.,	Th. 1050	
-	Maria Banda	Death		1		
m	William Beadle	Guria		Inn 1812 Year manned	Va.) Va.	
	8	Dirth	1775 1783 68 1803	(no 1812 War record	Tn. 1858	
	Full Name of Spream*	Mari				
771	Daburn Beadle	Death				100
-	9	Birth	And the Ethion		Va.	
	1	Mar.	not manni	ne		-
	Full Name of Special*	Death	THE PS 3 12	55, Madison Co., Al.		-
1.0	Elizabeth Bendle	Buria	1	(served war of 1812 H	alifat Uo	., Va.)
1	10	Birth		(served war of Tors u		
-	10		4 TT N. PE	I Amedda da Us		
-	Mary Boadle	Mar. Death	Nov. 1807	Amelia Co., Va. Madison Co., Al.		

Mari	sp See Trotman Family	Gra	up Dasfront.	ndy File of Humwille - Madis	on Co. Al Public Library's	Heringe Room
	FAMILY GROUP No		Husband's F			
	This Information Obtained Prom;		Day Hamb Your	City, Torre or Place County or Pro	The state of the last of the l	Add. Mrs. on Hurber
	Ham h. il. conc	Cht ad		ma rioù og I. j.	101/1n.	
303	Bouter- midle Bible		6 Fob. 10	3 liulison Co.	1 . N. Ble-led De	E08
	record dble ob.lier	Death	(Tob. 16)	6 - 0	M. Committee of the Com	
1000	andigon do	buriel		II III III III III III III III III III	S, A, of luntar	1110
	nocord R. 29. 5. 0.		of Residence		Carlotte and the state of	
	31, 51, 203, 17, 32,		illon Prior	Church Affiliation	Military Rec.	
	Va lay proves Vol.	His Fa		Mother's A	Malden Name	
	W. Barrier	1000	THE PERSON NAMED IN COLUMN TWO IS NOT THE PERSON NAMED IN COLUMN TWO IS NAMED IN COLUMN TW			A Delivery
	Walter Library Street	1		laiden Name .uni		
	II dia n Co. 1. Co.	Date			reviews, etc. Supre or Coursely	AAL bis m Til
	11:11		5 .ug. 16	2	on C., .1.	
		Chr'ns		5, Wilson Co.,	11)	
	A STATE OF THE STA	Burial	15 Er	tin la little Canal	ry, Huntsylll	1, 11.
	Compilers Lors	Places	of Residence			DESIGN SERVICES
	Address the Locust		tion if other than I		urch Affiliation	
			the Poponic		Maldan Namali and har	On a a b
1	Date Chaldren's Names to Full		ther Roberts:		The second second second	in County And Ma or Held In The Sold In the Wille or County And Ma or Children and
2	The second secon			THE RESERVE OF THE PERSON NAMED IN	reviere, atc. State or Country	Add lafe on Child
1,	legoloon S. stell	lileth	3Juno 1651	indison Co.	liable pg.62	
1	Pull Name of Sensor	leath	li liov. 1869		Jan Dia Dr. 02	
10	f Manter Program No A	Airial	Z. Y. M. A.			
11	2		8 Mar. 18	7, lia ison Co.	1,	1 30
4	Join Jand n	Mar.	li Sont.	6		
	Full harms of Security	Death				Louish
BEADLE	12	Burtal	3000 + 18	3.lia ison Co	1	Over
7	ra'n na . Tatnan		17 Oct.11.		11	
0	Full Name of Symposis	Death	12 July 1:		1	over
4	lic le	fiurial		Manle Hill Comet		- 1
W	4	Birth		O. Halison Co	11	
O	Annie Lathen Simpon		June 19		11	
	a. Hilliam dab eta m	Rurial	14 Jan. 19	Manle Hill Van		0 1
	15	Birth	J 160	5. Haison Co	n-1.	
	full part of plants.	Mar.	2 .lov. 1	99 " "	11	
	Full hame of Spanist'	Death	24 Jun. 19		II	
	Line Thomas madie	durial				
	S. C.	Birth	h or. les			
	Full Nation of Spensor*	Mar.	13 June 10	55		
	fild- and	Burial				
	7	Birth	the control			-
	Full Name of Species	Mar.				
	Toll Ages of Spaces	Death				THE RESERVE
	8	Burial				
	3	Mar.	1			
	Fell Reto of Spound*	Death	Thomas .	le named as "n	enheu" of	
	A CONTRACTOR OF THE PARTY OF TH	Burta	1 Abraham	andle in his il	1. Povod in	
	9	Hirth	andision	Co. Al 1858.		
	Publi Name of Speciars	Mar.				
	1	leath			ALIE PERSONAL PROPERTY.	100
	10	Birth				
		Mar.	N COLUMN TO THE REAL PROPERTY.			over
	Fell Name of Special*	Death				
		Suria	11			

The 3rd child of Thomas and Annie Eliza Beadle, Mary Alice Beadle, is shown above as married to Ferdinand Trotman. The Trotman family was among the pioneers of the town of Madison, and many members are buried in the Farley – Crutcher Cemetery there. Likewise, the Garner family was prominent in early Madison, and William F. Garner is shown as married to the 5th child of Thomas and Annie E. Beadle. Not only that, but the Brewer family (Annie's maiden name) owned a cotton gin in Madison and one of the family served as a mayor of the town. The intermarriages of the Graham family with other pre-arsenal families is covered in the report on the Dickson – Rankin Cemetery, and the many connections of the Jordan families of pre-arsenal days are covered in the reports on the Matkin Cemetery and the Jordan's Chapel report. The Beadle family was intermarried with all of these prominent pioneer families of the area, now shown to include the Timmons family.

me.	9-497					DEF	AR	TMEN	TO	F	COMMERCE-	BUREAU	F THE CENSU		118
HER DIVISION OF COUNTY THE	tsville 4	122.0	ul	T.									TES: 1920		ATION
of Institution X	tories, If my, and indeeds	to the sa	white ris								ENUN	ERATED BY M	E ON THE 9TH	DAY	or January
NAME of each person whose place of abode on	RRIATION.	100	ME	HALL MINISTER,	a	TELEN	SHIP,	BREE	ATTOS				NATIVITY AND MO		0
January L. 1920, was in this family.		1. 1.		. 1 1	162	:	11	He			Files of kirth of each person	and havetp of early be		ted Nucleo, plics the sici gas, ther factors from	or berritory. Most loomen birth
Salar agreeme true, then the piece mean and milities	Between state of the	14 3		1 11 1	:13	11.	12.	71		.	PRODU		Ferna		1 491
facilities have dary factory I, 1868. Stati	-32	1, 10	11	1 1 1	l ji		111	lif.	1 2	1	Plant of Lines.	Britter tempe.	Place of States.	Belle Learn	Manufaire.
• (1)		7 .	10	20 25 2	1 10	11	10	10	17 1			10			н
Preattle W. a.	Head!	OF	M	W 59 M			1	4	4 19	-	alabama	1 -62	alabama		aletoma
- Chiefeth	wife	013	F	W 148 M		1	1	1	4 10		Matrice		aletsma		alabama
Timmondew m.	son		M	W 24 5		1	1		Ne le		Madan		aletown		Vatama
- June	some ster		7-1	N 21 8				1	12/19	4	alebane		alatame		Matan
Caucer, Junia	Lodger	513	F	W 28 5		100	1		1	_	alabores		alabama		alabama
Bolware Charles .	Tread	OF	MI	3 74 M	1		1	1 12	4		alatama		alabama		South Broken
- Francis	derfe	300	F	B 52/M	3	10	143	14	a lea		alabana	1000 - 500	alabama		alatame
- grand	son.	2 18		B 2115		1			4	-	alabarra		alatama		Statema
- Lady Hird	Daug hter	14 12	F	B 1575				44- 4	a lea	L	alabama		aletama		aletama
Chapman, Mary	Jusa	OF	F	8 72 W	6	1		1 13	w Bu		alabama		Virginia	the second	Virginia
Terring Suns	steed "	R	M	A 19 A		10	13.0	250	44 4	4	alspania		alabama		alabama
- Yada	unic		F	3 18 N			1	Rer I	e m		alaspura		alapama		alabama
Hobbicson, Milley W.	need "	OF	i l	Mo 75 W	4		1	-	us Fm.		aldtown		Georgia		Georgia
adolph, John	todaw			8 50 N				1	UL ge	-	Clapma	1000	alabama		alatima
- mary	Fodger		F	3 45 M			1		-	-	alabama		alaboura		aletoma
white stores a	Todyer		F	8 39 W	4		1	-	14	in	alebana	0.000	Alatema		aletome
moun, Laura	stead '	R	F	8 27 NO			1	1	4 1	-	alabama		aletane		aletone
- Susie	wang hen	10	F	8 11 8		1	1	-	-		aletania		aletana		alstone
tritt charles	Lodger		M	B 245			1	1			alatara	Total State	alalama		Alabama
Aravia sylliam	Trade	R	- Carrier	B 27 1							alabama		alebanes		alabama
- Corn	wife		F	B 14 M		1	1	no la			alabama		alstone		alabama
- Busic	Having liter		F	B 23 5		1	1				Hauser		aletima		alebame
- Carrie W.	Hang the		F	A /14 5							Oletane		aletema		aletome
Islly Leanna	Oread.	13	F	B 50 W	d	300	1	1	to he		alatama		alabama.		alabama

The 1920 census of Madison County shows two of the children of John H. Timmons listed in the household headed by William Robertson Beadle. Irma and William Hardie Timmons ("the younger", a grandson of the senior)

were still living with their mother after her marriage to W. R. Beadle, but Eugene Rison Timmons (at age 26 at the time of the 1920 census) was independently living in his own household at the time.

The 1930 Madison County census shown below has Elizabeth Beadle living as a widow in the Huntsville household of her son-in-law, Hamer W. Hodges and his wife Irma T(immons) Hodges.

OP OF	amy	Aut		manne		vitet 24	4	-	A SWATE				PART OF BUILD	-	Author Page	A.P.I. Nette		100	0000		_	Total Ad	41	1
9	1	-	=-	禮	b	1	1	1		H	Section 1			PELE		222		18	1000000	TATES	量	1 12		
	3	-	-	-	H	24	115	414	P. 11.	14.	14 (8)	mee	Acres 14	* Minne	-			4 8	-			1		4
4	-	berto Butt	100	to steri	Ħ	-		of Task	48,00	1	b 20	354	S Selmon L	Materia		(to)			Seek.	But not trans		t look		1
-Wie	y bal	424 Grade	2	the plant	tat.	19			26 00	1916	1	7.	Container of	The same		11			this arts	Sections.	£ 25x1	link.	100	1
-		70 and	200	Sec. H			10	250	甄	. 54	-	The same of	- Districted in	Lines		N			A CANDIA	-			1	4
	197	Hilliam Down	. 7-	20	. 1	5.5	: bool	3622	\$100	14	46.00	Cartada.	1 count	Scarper.		W		1	- ask		2200	-	45/2	4
		- 4. Pain	21	Section			14				St. AA	South	Sales Company	Speckmen		20	_	100	Beetler	Simology.	67350	raw)	11	4
		- Xuch		Bearing.	ш	-	14	25/25	in let	1.4	25 64	1	Section	Property		M	-	- 64	The street	-	1000	1.1	4-4-	4
	172	Lawrence Jak			.03	THE	73	thir.	17.00	니설	it pe	Circles	STREET, ST.	Distriction.		8-	-	- 10	Simon.	Sales de la	17.74 S		-	+
-		250	GL	74-4	14	200	100	21/2	25.5	43	Dr be	San Marie	Jackson .	Continue.		15-	+	7	The same	Bear of the	Strant.		-	÷
:44:3	5.21	the felo		theed.		190	5- 3 04	22	SLICE.	13	4.7	The state of the s	-	(Molanne)		1/4		- 0	- Contist		1224	100	The last	4
+	-	- direct		7 m			15	1	甜	11	O.P	O'Andreas or	betterfor -	Mineria.		10.00	1	10				1		Ť
-	+	- different	- 85	Super-	1-1		15	tal of	Add 5			60.60	3.5	7.00		7	1	1						1
Total .	10 Ta	24		Hose	10	4340					言語	White with	Chicago -	Claren		74	1	1	Saide	Augition	CARY	100	(Har)	T
-DEU	-14	The same of the	7.	25.16	15		TT	36	12万	V 157	the see	Elekan	Diam'r.	Tel Advances		Di I		Sh	direct	- President		1		3
		-	_	Barrier St.	17			2129	100	13.	79.14	Later Service	Schoolson	Charme		M.		115						1
		Same Fred		Seren	-17	5. E.	Tw	Vi lee	15 5	1.	hal be	A Cartelina	Child Selection in	Headama		1.62		1.6	SLeet's				-	1
ingle	2 113	Maderial	6-12	Here	10	4.5	120	75.75	1490	E 17	toel on	Accessor.	Same and	September 1		808		100	Continue	Singual.	34.113		(40)	4
	1	- Bridge		That well		F. 3	1.00	34.0	H. CHILD	k:1/3	Fig. 3s	Same	dimmon	- Constant of the local division in the loca	_	LM.	-	- Ib		Combinion	4280	7 Divi	-	4
	1	- Barnis		Marrie La	44	3.47			433		(X) d		of Said State S	- Trainings		100	-	10		Seat Ve				4
1		Column Same	26	Sean	44	3.1		2010		1	N/A	Statemen	distant.	Statemen	-	ot	-	1		all the state of			24	4
		Stanier Ville		Buch	44	12 13	1.8	212			20.0	Richard.	Airlan	Teleforne	-	1.4	+	10		House .	CK 81 V	194	101	4
	-	Glord Zhip	-	Grands	44	1 1		四月			35,3	Section Section	Windows !	Anna Anna	-	1.75	+	14		Creek M.	7747	194	Par	4
325	12/16	Section Hay	Sec.	Silver.	13	20	E mu		機			- Himman	the marghetic	Elm	-	19 1	-	10	Glink	Se particulation	drive	199	100	d
-	+	- Act		A. 100		+-		2 10		51		Mala	Girana.	alexa.	-	1.4	1	1					11	1
	-	andre francis		Sea on		2.7		100		SH.	1	acadam	SE COMPANY	Differences		12	1	1	Name of		1.0			П
-	B 77	Lawre QL		No. 5		20	1 1	Fall of	北市	1		alat.	Contract of	Colistoner		14			Contina	But hillion	2745	A Daw	24	3
	1	- Belan		1644 - H		-		10		र दि	Sela	Charleson .	Mary to	Steden 10	mercan.	14.6	1		diam'r.	H	1	2.1		1
		- Buch		Monda		1100		20/00			Trul	Same and	4 Marion	Transact.		36			ALC: MINES			1.1	1	
	14.74	12 11 100 1	TANKE	Spine	11	45-0		14.79	14.200	ot law	Seles	Secret Post	1000	Sugar		3 1	-	1	- COMPANY			1.1	712	4
-		200	ACT.	Oak st		1.7	. 4	210	700	HT ALL	200	dillowani.	Salaine.	Lidona	-	41	-	1 3	Jan	-		-	-	Н
	1	Samuel To Bu	ing.	20, 5	4	1	V		1000		Buch	Militaria	Sharana.	- Charles	-	34	+	-	Catalan.	6	100	1	10	4
24	15175	STATISTICAL STATES	Summer.	200	RC.	Here			4.80		750	The same	-	P.Service	-	0	+	1 5	Siemerik.	Desirable	S117/	A 34	Pit .	4
- 4		Ling		Day-	+	-	- 5	1200	中型		24/6	-	10	dhaman	-	15	-	1 2	-			11	1	H
-	-	Charles I	god.	22	+	-	· v		44		Philips	Western	- Commence	All the Sand	-	14	-	11		Tietil	7791		De.	
30	11/20	Janual Br		See A	10	Alton			128		2010	Milana	Medical	State		i di	1	1 1	- Alikania	ALC: U	1	1		
40	** 21	mout S	Parks.	Smile	1"	- Alleria			20		200	Clair.	Give	Trate		10		L	- Indonesia	(Jamel	NA514	er law	ma	
		Chillian Fac		2.3	+				176		200	Chr. Ca	distance	(Calanto		135		1 0	a distant	1		100		
0	1	Same day	-	Same	1	1	1 10	She			3/2	Smithal	Sant Beach	Santilli of		100		1 1	Chile	Bagninger	19057	it lyte		Я
423	I by	Karley Lange	A with	Moud		/dire	175	4/10	elih b	2.74	in h	Elden	Henry	Bethemp	-	. bi	-	1	diam	1	-	-	200	
5.	1			Maria	4	1.0	34		12:1		250	Stelano	Bearing and	Conference war		0	-	1	N. States	-	1	1	20	_
1	1	- Holes		Marin San	-1		1	13/2		5	30.0	Elabama		- Children	-	0	-	1-6	S. SAMEL	-		1	-	
-	-	- Min	conte	200	4	-	1		101		200	Marian	A STORES	- Water	-	0	-1-	1 1	a middle	-		1	-	-
	-	- A 160		Sec. 6	-	-	100		Clark		184	- Sections	(A) offering	Transaction.	4	1.0	-	4.9	of other trans		es Charles	1	463	-
20	SA IN.	ATTOLIS HE	-	100	- 15	2524	Ma		LIP		14.5	Addition in	- Marie	Made	+	-	-	1-0	4 Chest	Sections	Mary St.	04>4-	Tis.	
-	+	127 000	-	-	+	-		100	4	1	- 3	-	- Cristana	- Control - Control				1 7	of Street,					
_	4	464	-	of the same	4	-	11	100	100	- 11	-	1	-	-	-	W	-	1 7	Marine Statement	Can rep	Jaw	or year	lited	
	Name	Section 4.	2	-	-	150	1	1730	4	-	12.0	10000	- Annahara	The same	-	4			A STATES	-	desire.	1	1	-

The children of Elizabeth ("Lizzie") Timmons Beadle had divided the family inheritance from their grandfather William Hardie Timmons in 1913.

William H. Timmons et als

TO

H. HOLMES CREBS

This Indenture made and entered into, the rirst day of February 1913 by and between Samuel A. LAtham as Commissioner of the one part, and H. Holmes Crebs of the other part.

WITNESSETH:

That, whereas, heretofore on the first day of October 1912 Lizzie T. Beadle,

Burdian of William Hardy Timmons and Irms Rebecca Timmons filed her certain petition in

the Court of Probate of the County of Madison, State of Alabama, averring therein that

Tiliam Hardy Timmons, Irms Rebecca Timmons, Eugene Rison Timmons and Sophie T. Jordan

were joint owners of the trasts of land hereinafter particularly described, and praying

The She sale thereof, for partition and division amongst said joint owners as by Statute

MAD. Co. AL Deed Book 105 Fages 513-5 (198)

provided.

And whereas, on the fifth day of November, 1912 the day fixed for the hearing or said patition, a degree was rendered therein whereby it was cridered adjudged and degreed that the said lands be said for division and partition amongst said joint owners and said famuel a. Lather was duly appointed as Commissioner, as by statute provided, to make sais of said lands, and whereas, the said famuel A. Lather as particularly shown by his said Réport, filed in said Court of Probate on the sixteenth day of January 1915, made sais of said lands at public outery for each on Thursday, the said sixteenth day of January 1915 in front of the Court House Deer in the City of humaville in said County and at the and sale M. Holpes Crebbs became the purchaser thereof at and for the sum of Fourteen Thousand three Buildred and firty Dollars (514,500.00) that being the last highest and best bid therefor.

And whereas The said Samuel A. LaThan as such Commisseioner duly reported said sale to the said Court of Probate on the said sixteenth day of January, 1913 resiting therein his said.

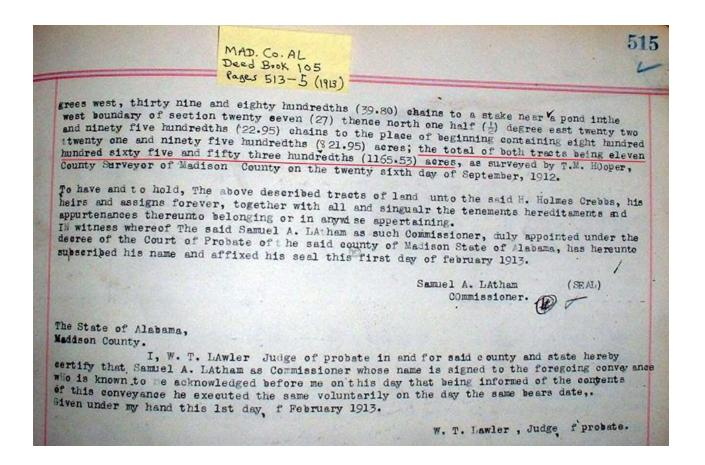
in the premines; and Report so made by the said Samuel A. LAtham as such Commissioner and whereas it said Report so make by the said Samuel A. Latham as such Commissioner, was duly confirmed by the said Court of pro ate on the sixteenth day of January 1013, and by the decree of said Court of Probate the said Samuel A. La ham was ordered adjudged and decreed to make a deed conveying to the said M. Bolmes Grabs all the right title, interest and estate of the said Willes Mardy Timmons, Iron Research Timmons Eugens Rison Timmons and Sophie T. Jordan in and to the lands in said petition described and in said decree and report of sale particularly set forth.

Now therefore The said Samuel A. Lathel as such Con missioner heretofore appointed under a decree of the said court of Probate for and con-alderation of the said sum of POURTERN THOUSAND THOSE RUNDING AND PIPTY DOLLARS (014,300. 00) in hand paid The receipt whereof is hereby acknowled od and as by the decree of add Court of Probate required and directed has this do given granted sold and conveyed and no by these presents does give grant bargain sall and convey unt, the N. Nolmas Creaks, all the right title interest and estate of the said William Marcy Timmers Iras Revoces Timmers Rugers Rises Timmers, and Sophie T. Jordan, in and t the lands so deserbed in said petition and in said degree and report of sake, situated in the county of Madison State of Alabama, and particularly described as follows:

All of the lands known as the Timmons Place with the exception of one quarter of an acre included in and contiguous to the family exemptery with a right of way therete and more particularly described as follows:

west quarter and south west part of the south east qur ter section sixteen (16) twomship five (5) range one (1) west and the west part of the north east quarter section twenty one (21) temmship five (50 range one (1) west and the north west quarter and south west quar-(21) township five (59 range one (1) west and the north west querter and south west querter and south east quarter and west half of north east querter sect in twenty two, (22) township five (5) range one (1) west and the west part of the south west quarter section twenty three (23) township five (5) range one (1) west lying north of the Tennessee River; and the North part of section twenty saven (27) township five (5) range one (1) west and all of section twenty six (26) township five (5) range one (1) west and the North part of section twenty seven (27) township five (5) range one (1) west and the North part of section twenty seven (27) township five (5) range one (1) west and twe for large and the North part of section inteen (15) thence north one half (5) degree west, forty and fifty humiredthe (40.50) chains to the center of said section; there south eighty nine and one half (5) becree east forty and fifty humiredthe (40.50) chains to the current section; there south one East (4) Degree west, forteen (10.00) chains along the current section; there are (4) Degree west, fifteen (15.00) chains along the quarter section line, to a one haif (2) begree west, fifteen (15.00) chains along the quarter section lies to a stake, thence south eighty nine and one half (20.0) degrees east, tenty five (25.00) chains to a stake man feet Pend; thence south one half (3) degrees east, twenty five (25.00) chains to a stake on the south boundary of the section; thence southeighty nine and one half (25.0) legrees east, four and twenty funderedths (4.20) chains along the section line to a stake in William Joiner's sorner; thence south twenty three (27) degrees west, nine (9.00) shains to a stake; thence south fourteen (14) degrees east eighty and fifty hundredths (3.50) chains to a stake man a pond; thence south twenty alk asi three fourths (25.5/4) degrees east fifty hundredths (4.50) chains to a stake in the center of the old degrees east four and fifty humiredths (4.50) chains to a stake in the center of the eld read; thenes south twenty nine and one fourth (20) degree west nine and sixty seven him-Feat; theres south twenty nine and one fourth (20:1) degree west nine and sixty seven interacts (9.57) chains along said road to a stake in the east and west quarter section line; there earth eighty nine and one half (20) degrees west twenty four and fifty hundred he (20.30) shains along the quarter section line and the center of the public road to the center a section twenty one (21) thence north so half (5) degree east, thirty nine and fifty one hundredths (30.50) chains to the center of the north boundary line; theree north stahty nine and one half degrees (20) west forty and fifty hundredths (40.50) chains to the place of beginning containing three hundred thirty four and fifty seven hundredths (33.57) agrees.

(22) theres has another trast beginning in the south west corner of section twenty the (22) theres morth one hair (1) degrees eart, eixty ums in fifty two hundredths (61.52) shairs, to a stake in the center of the old road; thence north thirty eight and three fourths (36.3/3) degrees east twenty two an eighty hundredths (22.00) chains, along the road to a stake in the north boundary of section twenty two (220 theree south eighty nine and one half (20)) degrees east, forty six and forty seven hundredths (26.47) chains to a stable one half (20) degrees east thirty nine and farty six hundredths (30.46) chains to the center of the north boundary of the north east quarter; thence south end and one half (20) degrees east forty eight and fifteen hundredths (20.10) chains to a stake in the quarter section like forty eight and fifteen hundredths (20.10) chains to a stake in the quarter section like in section themselved the north hand of the Fernesses liver; thence as the river meanshains to a large red dat on the north hand of the Tennesses liver; thence as the river meanshains to a large red dat on the north hand of the Tennesses liver; thence south sixty three (34) degrees meet four and eighty hundredths (6.00) chains to a stake; thence north thirty feur (34) degrees meet four and eighty hundredths (6.00) chains to a stake; thence morth saventy we can (77) degrees meet four and eighty hundredths (6.00) chains to a stake; thence morth aventy two (22) degrees meet (57) degrees meet four and eighty hundredths (6.00) chains to a stake; thence morth aventy we seem (77) degrees meet four and eighty hundredths (6.00) chains to a stake; thence morth aventy we even (77) degrees meet four and eighty hundredths (6.00) chains to a stake; thence morth aventy we even (77) degrees meet four and eighty hundredths (6.00) chains to a stake; thence morth aventy we even (77) degrees meet four and eighty functions to a stake; thence morth aventy we even (77) degrees meet four and eighty functions to a stake; thence morth aventy account f



The deed above records the disposition of the old Timmons Place to H. Holmes Crebbs, passing the lands out of the Timmons family forever. Samuel A. Latham was acting as the Commissioner of the Probate Court for the transaction. At the time of the sale in 1913, the property consisted of 1165.53 acres, excluding the family cemetery and a reserved right of way for access to the cemetery. The Crebbs family mortgaged the property to the W. R. **Rison** Banking Company in 1916, but the mortgage was fully paid in 1918 by H. Holmes Crebb. One can only speculate about the recurrence of the names **Rison** (banking company and Eugene **Rison** Timmons) and **Latham** (Probate Court Commissioner and Lizzie's maiden name). One thing is certain, however. The family retained the rights to the family cemetery -- and at least Sophie Timmons Jordan continued to visit the old cemetery regularly for many years.

H HOLMES CORBS & WIFE MORTGAGE OLLIE H CEBS 14 March 1916 14 March 1916 Mattie Lee Gilliam NP W R RISON BANKING COMPANY 15 Mgrch 1916 MTO 138 54B 12000 Nov 1 1916 ... do grant, bargain, sell and convey unto the sad W R Rison Banking Company the following described real estate situated in Banking Company the following described real estate situated in Madison County to wit:

All of the land known as the Timmons place with the exception of one fourth of an acre consisting of the Family grave yard, cemetery or burying ground and the right of way thereto.... and the northwest quarter and the southwest quarter and the south east quar ter and the west half of the northwest quarter of section 22, township 5 Range 1 West (and other lands)

To have and to hold unto the said W R Rison Banking Company its successors, representatives and assigns, in fee simple forever... full this the 20th day of Mch 1918 W R Rison Banking Co By R H Canterberry Asst Cash."

The photos inserted below show the detail of the markers and tombs for each of the family members not already depicted in this report.



Timmons Cemetery, Redstone Arsenal, Madison Co. AL, Dec. 3, 2002



Timmons Cemetery, Redstone Arsenal, Madison Co. AL, Dec. 3, 2002



Timmons Cemetery, Redstone Arsenal, Madison Co. AL, Dec. 3, 2002



Timmons Cemetery, Redstone Arsenal, Madison Co. AL, Dec. 3, 2002



Timmons Cemetery, Redstone Arsenal, Madison Co. AL, Dec. 3, 2002



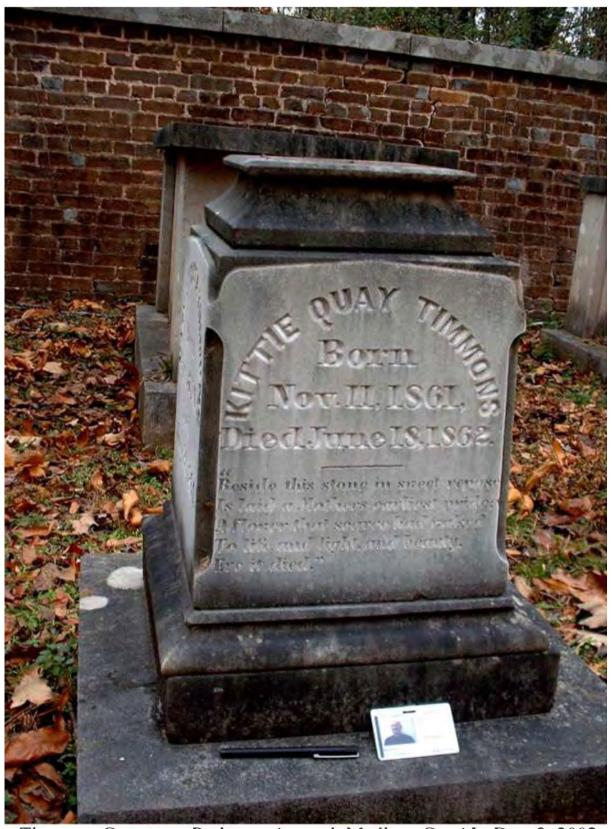
Timmons Cemetery, Redstone Arsenal, Madison Co. AL, Dec. 3, 2002




Timmons Cemetery, Redstone Arsenal, Madison Co. AL, Dec. 3, 2002




Timmons Cemetery, Redstone Arsenal, Madison Co. AL, Dec. 3, 2002



Timmons Cemetery, Redstone Arsenal, Madison Co. AL, Dec. 3, 2002



Timmons Cemetery, Redstone Arsenal, Madison Co. AL, Dec. 3, 2002



Timmons Cemetery, Redstone Arsenal, Madison Co. AL, Dec. 3, 2002



Timmons Cemetery, Redstone Arsenal, Madison Co. AL, Dec. 3, 2002



Timmons Cemetery, Redstone Arsenal, Madison Co. AL, Dec. 3, 2002



Timmons Cemetery, Redstone Arsenal, Madison Co. AL, Dec. 3, 2002



Timmons Cemetery, Redstone Arsenal, Madison Co., AL, July, 2002. (Rene Seigh in possible grave depression outside west wall.)

As a final item, it is interesting to note that a Finch descendant reported that oral tradition has held that the Timmons family "had a lot of trouble with tuberculosis". That could easily explain why so many of the children of John Timmons and Catharine Quay Finch died young, before modern medicines could have saved their lives from the disease. The story as communicated indicates that the walled cemetery was perhaps used for a time in the 1960s or 1970s for occult activities, as it was hidden in a wooded area, as well as walled to prevent unwanted observations from outside.

E-MAIL FROM WANDA YELVERTON OF TAYLOR LAKE VILLAGE, TEXAS (September 13, 2002)

Dear John,

Ned showed me the e-mail from you and I was tickled to learn that you were doing the cemeteries on the Arsenal. I have a connection there. In 1970, when we lived in Huntsville, Mother learned that a relative was buried in the Timmons cemetery and she, Melody and I set out to find her grave. We stopped at the Guard Shack and asked the guard if he knew where the Timmons Cemetery was. He said, "Oh, yes, we have seances there."

Needless to say, Mother and I were not too impressed, but we did want to find the cemetery, so I asked if he could give me directions to get there. About that time another guard came up so the first told me that he was finished for the day and would be glad to let us follow him to the location.

When we got there, he asked if anyone in the cemetery was a blood relative, and I told him "Yes, Margaret L.Finch was her name". He then told me if I would give him anything that belonged to me, he could get her to "come out" faster! At that, I explained that I did not have anything to do with the occult, and I would not help him to be. He left very disappointed. We went up, and I took pictures of the brick enclosure, but my Margaret Finch did not have a marker. Several months passed, and I was at a dry cleaners at the corner of Drake and the Parkway, and would you believe, I met him inside. He recognized me and began to ask for even a Kleenex to use at the seances. I again told him no, and he left.

Here is what I have on the Timmons:

Hugh Finch, my gggg uncle, Margaret's father, and Elizabeth Quay his wife moved to Limestone or Madison Co. AL about 1815. They had a daughter Catharine Quay (born 1800 in SC) who married John Timmons, who was born in 1790. Hugh Finch died 13 Oct 1842, and his wife died after 1850. John Timmons died Nov 1, 1845. Catharine died Aug 12, 1840.

John Timmons and Catharine had William Hardie, b. Aug 22, 1838, died Jan. 16, 1906. He married Annie Eliza, b. July 6, 1835, died June 7, 1905. William Hardie was raised by his Aunt Margaret Finch, and she died in his home Aug. 3, 1899. (So says the obituary.) William Hardie and Annie Eliza had Kitty Quay, b. Nov 11, 1861, died June 18, 1862. Then Eugene, b. Dec. 22, 1865, died Feb. 21, 1870. Next, J.H., b. Feb. 6, 1868, died Apr. 11, 1899. Wm. Hardie and Eliza named a daughter Margaret Ann, b. Oct 1833, died Aug 6, 1836. The last daughter, Amanda E., died Nov. 11, 1844.

All this information is from Ruby Finch Thompson, who wrote **FINCH FAMILIES OF DIXIE**. I am copying from the letter to Mother. In another letter she thanks Mother for the drawing of the cemetery. I do not know if Mother sent the only drawing she had, but it is not in her papers. I know that we took pictures, but they may be in our slides, and I will have to look them up. Mother may have sent them to someone.

One page 247 in her book, **FINCH FAMILIES OF DIXIE**, Ruby wrote that Mother met an old man who said he was a descendant of a Timmons slave and that they held seances at the cemetery. This was made up, because it happened as I stated above. I am sending all this so that maybe it will help you with one cemetery.

Ned went with us later, and we walked around the homeplace, and only a chimney remained. If you have more data, or if Ruby's is wrong, just chunk it. If you have more information and pictures, I would love to see them.

E-MAIL FROM WANDA YELVERTON OF TAYLOR LAKE VILLAGE, TEXAS

(September 14, 2002)

I went back to double check my data and found I made a mistake on the date of Catharine Q.'s birthdate. It should have been 1808 instead of 1800. That is in keeping with the fact that she was 32 years old. She and John Timmons were married Dec. 25, 1830 - - probably in Madison Co., but Mrs. Thompson did not list where. Yes, J.H. who is buried outside is the son of Wm.Hardie. I do not know if Margaret was living with her sister, Catharine Q. and John before they died or not. Notice that Wm.Hardie was two when his mother died and five when his father died. Margaret was said to have raised him. As to the obit of Margaret, I do not know where Mrs. Thompson found it, but she mentioned it. Billie, my brother in Muscle Shoals, worked with her son {Mrs. Thompson's son}, and Billie told me some months ago that she had died.

Hugh Finch, father of Catharine and Margaret was the brother of William (Billy) Finch, my ggggrandfather. Margaret was born 1800 in SC and died August 3, 1899. **Mrs. Thompson said that the family was plagued with TB and she felt that the deaths of the Timmons were probably due to the same.** She was not sure. I do not take too much of what she said as fact, after what she wrote about Mother and the decendant of the black slave!

Have you come across Hugh Finch and Elizabeth? I do not know where they are buried. They must have lived somewhere close to Timmons for John to have met Catharine. Mrs. Thompson said in her book that Hugh was in needy circumstances in his old age. He was a Justice of the Peace at an earlier time.

Ned and I have tried to piece together where the homeplace was. Ned does not remember at all, except we got a brick. I seem to remember we went past the cemetery just a short way because we saw the chimney bricks. We did not go exploring. It was in plain view. The chain link fence was built after 1970, because it was not there when we visited the cemetery. We just walked up to the wall.

In view of the above, it would seem that the Timmons family in Madison County perhaps represents the epitome of the tragic outcomes of the Old South's way of life. John Timmons amassed an enormous fortune, with associated power and prestige for the time, entering into "high finances" of transactions with numerous other plantation owners. He married well and started a large family, but few lived to maturity. Even before the ravages of the Civil War, his family was in demise with respect to their health. Only one son, William Hardie Timmons, survived into and through the Reconstruction period after the war. William in turn was survived by only one adult daughter and a few grandchildren from his son John H. Timmons. Eventually, the grandchildren of William (and his sole remaining child, daughter Sophie Timmons Jordan) sold the old plantation out of the family. Now only the cemetery itself, hidden in deep woods, remains as witness to the grandeur of the early Timmons plantation life – truly a grandeur "gone with the wind".

Prepared by John P. Rankin, February 6, 2005; revised September 20, 2005